

April 26, 2022

Ms. Sue Brown, Town Planner Zoning Board of Appeals Manchester-by-the-Sea Town Hall 10 Central Street Manchester-by-the-Sea, MA 01944

Via: Email to Sue Brown, Town Planner (<u>browns@manchester.ma.us</u>);

smellish11@comcast.net; eglenn@mit.edu; gpucci@k-plaw.com; and

federspielg@manchester.ma.us

Reference: Supplemental Environmental Peer Review Letter

Chapter 40B Comprehensive Permit Application

O School Street

Manchester-by-the-Sea, Massachusetts

B+T Project No. 3344.00

Dear Ms. Brown:

Beals and Thomas, Inc. (B+T) is providing this supplemental review documenting our Environmental Peer Review of the Chapter 40B Comprehensive Permit Application Filing for 0 School Street ('the Property') in Manchester-by-the-Sea, Massachusetts. We understand that SLV School Street, LLC (the Applicant), proposes to develop a 40B housing project consisting of 136 apartment units, 34 of which are designated to be affordable, with associated site improvements (the Project).

B+T issued a preliminary memorandum on February 22, 2022 and an initial letter to the Board dated March 7, 2022, which presented the results of our site visit and our initial review of the original documentation submitted by the Applicant. As a result of our initial comments, the Applicant has submitted the following supplemental documentation, which served as the basis of our review:

- SLV School Street Response to Beals & Thomas "Initial Environmental Peer Review Letter" dated March 7th, 2022; dated April 5, 2022, prepared by Strategic Land Ventures
- Wetlands Bylaw Waiver Requests updated April 5, 2022

We have reviewed the documentation above with respect to the requirements of the Massachusetts Wetlands Protection Act (M.G.L. Ch. 131, S. 40) and its implementing Regulations at 310 CMR 10.00 (collectively referred to as the 'Act'), and Article XVII of the Manchester-by-the-Sea General Bylaws: General Wetlands Bylaw (Rev. April 2015) and the Manchester-by-the-Sea Wetlands Regulations for Administering General By-Law Article XVII (2021; collectively 'the Bylaw').

Review Format

To establish clarity for the Administrative Record, we have included the comments from our initial letter report dated March 7, 2022, followed by the Applicant's responses in *italicized* font, followed by our current comments in **bold** font to document the status of our original comment.

For ease of reading, we have also omitted the introductory text from our March 7, 2022 correspondence which characterized the site conditions and provided an overview of the Project.

Bylaw Waiver Requests

1. B+T performed a review of the Applicant's Wetland Bylaw Waiver Requests prepared by Strategic Land Ventures (Section 10.2) in the context of the Site Development Plans and the findings of our February 9, 2022 site visit.

| By-Law or Regulations Section | Requirement | Explanation |
|--|--|--|
| | | |
| Wetlands Bylaw Section 1.2.2: Use of Home Rule Authority | Protect vernal pools as an additional resource arearecognized by the Town as significant, but not included in the Act; | DEP does not regulate vernal pools, only vernal pool habitat. Vernal Pool habitat does not extend into uplands under DEP regulations which is in contrast to the local bylaw. The Applicant cannot adhere to this local bylaw. This would effectively make a 130' no disturb area around any vernal pool, which would require a major redesign and a |
| | | substantial loss of units. |



B+T Previous Comment:

a) Necessity of relief: Granting the Applicant relief from the Bylaw's regulation over Vernal Pools would be necessary if such is the case that the 100-foot extension of the vernal pool boundary (and subsequent 30' No Disturb Zone) and such waivers are Consistent with Local Needs and are required to permit the construction and operation of the Project. As not all of the PVPs and CVPs constraining the Property have been delineated (see Comment No. 11), there is not enough information to determine whether or not what is described as a major redesign or a substantial loss of units would occur.

Applicant Response: Adherence to the local 200' buffer and associated 130' no disturb area around vernal pools would require major changes to the plan and loss of units. The two CVPs north of the site have been delineated and have been shown on the recently submitted plan set dated 3/23/2022. We are seeking waivers from local vernal pool provisions but will demonstrate how the plan complies with DEP regulations and does not impair vernal pool function.

B+T Current Response: Although we concur with the delineation of the two CVPs noted herein, we recommend that the two newly delineated PVPs within the A Series also be shown on the plan. It appears that some level of a waiver will be necessary from the PVPs within the A Series wetland, but without the delineation being represented on the plan, it is unclear how the Vernal Pool setbacks would affect the Project specifically.

Also, for clarity, it is our interpretation that there is not a "200' buffer" to Vernal Pools as noted in the Applicant's response above. We read the Bylaw and Regulations in combination as protecting the pool plus 100' from the pool perimeter as the Vernal Pool Resource Area. The 100' buffer zone then follows (which does yield a 200' jurisdictional area from the pool, but the inner 100' of this is a resource area, not buffer zone). Within the outer 100', or the buffer zone, there is a 30' No Disturb and a 50' No Build zone.

b) Alternate methods of compliance: More information from the Applicant, including the delineation of MAHW of the PVPs and CVPs, is necessary to confirm the necessity of the requested waiver, and to ascertain if alternate design strategies (e.g., retaining walls to minimize off-grading, but with consideration of vernal pool species movement corridors) would be applicable/appropriate.

Applicant Response: As shown on the plans dated 3/23/22, all VP boundaries have been delineated except for VP A North. Vernal pool A North was flagged on 4/1/22 and can be shown on future updated plans



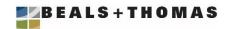
B+T Current Response: We understand from this comment that the intent is to show the PVP within the A Series on future updated plans. We recommend that these plans be submitted to the ZBA prior to the Board rendering a decision on the waiver request to fully understand the dimensional relief that is requested.

c) Adverse impact of approval: B+T recommends that an exhibit be prepared or linework added to the site plan showing the extent of the locally jurisdictional Vernal Pool Habitat and associated No Disturb Zone with respect to the Project to help determine the necessity of the waiver. Not enough information appears to be presented in this application package to render a decision.

Applicant Response: the locally jurisdictional 200ft VP boundaries are shown on the updated plans dated 3/23/2022 to show necessity of this waiver. Adherence to this no disturb zone would effectively make the project unbuildable. We are seeking waivers from local vernal pool provisions but will demonstrate how the plan complies with DEP regulations and does not impair vernal pool function.

B+T Current Response: B+T understands that some manner of a waiver to the vernal pool setback provisions will be required by this design. The Applicant notes that they will demonstrate 'how the plan complies with DEP regulations and does not impair vernal pool function'. We recommend the Applicant provide a synopsis of engineering or construction management solutions being explored to achieve this protection, particularly as it relates to the removal of potential ledge outcrops up-gradient of the A Series PVPs. In the vicinity of the A Series PVPs, work is proposed to extend down-gradient from the crest of the slope above one of the vernal pools with significant ledge. We feel that a greater discussion as to how work will be undertaken to avoid impacts to the PVPs during construction is warranted.

| Wetlands Bylaw | Any incremental activities, changes or work | This local requirement goes |
|-----------------|---|--------------------------------|
| Section 2.2.13: | which have, or may have, a cumulative | beyond what isrequired in |
| Definitions | adverse impact onthe Resource Areas | the Wetlands Protection Act. |
| | protected by this By-Law. | |
| | | The terms "cumulative" and |
| | | "incremental" are not defined. |
| | | Thus, it is open to subjective |
| | | interpretation and could |
| | | require a major redesign and a |
| | | substantial loss of units |
| | | depending on the local |
| | | Commission's interpretation. |



B+T Previous Comment

a) Necessity of relief: The noted language above relates to the definition of "Alter"; the definitions section of the Bylaw does not itself impose any requirements. Therefore, it appears that the waiver being requested is actually from Section 4, which regulates alteration of resource areas and buffer zones. We request that the Applicant confirm the intended waiver.

Applicant Response: Waiver is being requested for the expanded nature of this definition as the definition extends beyond the WPA. The submitted plans demonstrate compliance with all applicable DEP regulations.

B+T Current Response: At this time the submitted plans do not clearly demonstrate compliance with all applicable MassDEP regulations. For example, the plans do not quantify total RFA impacts in relation to total RFA on-site in compliance with the performance standards of 310 CMR 10.58(4). Although we understand that some of this information is forthcoming through the NOI process with the MCC, we caution against noting compliance with the Act and its implementing regulations based on the information submitted to date until the project is reviewed and approved by the issuing authority.

Resource area impacts in the form of potential BVW impact and Riverfront Area impact will be required for this design. Additionally, potential impact to the additional jurisdictional boundaries applied to PVPs and CVPs under the Bylaw may also be necessary. The Applicant has specifically framed this waiver request around the language of the Bylaw which allows the MCC to consider cumulative and incremental adverse impacts as alterations.

Applicant Response: The bylaw contains stricter standards than the WPA. Resource area impacts are required for this project and will meet all relevant performance standards under the WPA.

B+T Current Response: B+T understands that this information will be forthcoming through the NOI process with the MCC. If a waiver is granted to this provision, then the Project will still require review for compliance with the Act and its implementing regulations as the Applicant notes.

While we acknowledge that the terms 'cumulative' and 'incremental' are not provided standalone definitions in these local rules, the Bylaw's Regulations do provide a definition for interpreting 'Significant Immediate or Cumulative Adverse Effect' (Section 2.28) to guide the MCC's decision-making process:



2.28 "Significant Immediate or Cumulative Adverse Effect" means an impact that would under reasonable assumptions result in a measurable decrease in the function of a Resource Area protected by the By-Law at the site or proximal to the site, taking into consideration past losses, current conditions and the projected impacts of reasonably foreseeable future work resulting in similar, comparable, or other discernible impact and disturbance, as determined by the Commission.

When an activity that may not be significant in and of itself, or incremental activities that may not be significant in isolation, but cumulatively have an adverse impact, that activity may have a Significant Immediate or Cumulative Adverse Effect. Determination of Significant Immediate or Cumulative Adverse Effect shall be made on case-by-case basis, considering all relevant evidence presented and which shall include but not be limited to attritional loss and history of activities within Resource Areas.

Applicant Response: This interpretation would go beyond what is required by DEP and would effectively make the project unbuildable. Waivers of local provisions are being sought and, as will be demonstrated by the Applicant's consultants, the project will not have an adverse impact on Vernal Pool function.

B+T Current Response: It is unclear from the Applicant's response if the Project is unable to meet this standard of No Significant Immediate or Cumulative Adverse Effect. While we acknowledge that this definition is expanded beyond those defined by the MassDEP regulations (310 CMR 10.04), we recommend that the Applicant still consider and respond to whether or not the Project will result in a measurable decrease in resource area functions noted above. That said, regardless of the outcome of that evaluation, we acknowledge that a waiver from this provision may be desirable to avoid uncertainty during the NOI permitting process.

We recommend that the Applicant provide a written statement as to whether or not the Project can satisfactorily meet the Regulation's test for *Significant Immediate or Cumulative Adverse Effect* as defined in Section 2.28. If the Project cannot meet the standard, we recommend that the Applicant detail which Project components would not comply.

Applicant Response: A statement or report of this nature would be more common during the NOI process. The Applicant would be comfortable with a condition in the Comprehensive Permit requiring us to make a similar statement as part of an anticipated filing with the Conservation Commission under the Wetlands Protection Act.

B+T Current Response: Please refer to our comment regarding the previous response.



b) Alternate methods of compliance: Alternative methods of compliance can be evaluated once the Applicant confirms/identifies which Project aspects would be in non-compliance.

Applicant Response: The Applicant will be submitting a Notice of Intent to the MCC under the Wetlands Protection Act and will adhere to those regulations and requirements.

B+T Current Response: Acknowledged. However, we recommend that the Applicant provide as much documentation to this effect, in essence, an alternatives analysis, as is feasible during the waiver request process.

c) Adverse impact of approval: The potential for adverse impact of waiver approval can be evaluated once the Applicant confirms/identifies which Project aspects would be in noncompliance.

Applicant Response: The Applicant will be submitting a Notice of Intent to the MCC under the Wetlands Protection Act and will adhere to those regulations and requirements.

B+T Current Response: Acknowledged. Please see the above response.

| Wetlands Bylaw | The boundary of the Resource Area for | This bylaw would extend the |
|----------------|--|---------------------------------|
| Section 2.9.5: | vernal poolsshall be the 100 feet | resource area boundary 100 |
| Definitions | perpendicular to the mean annual high- | feet into the uplands, which |
| | water line defining the depression. | greatly exceeds the Wetlands |
| | | Protection Act definition which |
| | | has the boundary ending at the |
| | | edge of the resource area. |
| | | Adherence to this bylaw would |
| | | effectively create a 130-footno |
| | | disturbance zone around any |
| | | vernal pools which would |
| | | require a major redesign and a |
| | | substantial loss of units. |

B+T Previous Comment

a) Necessity of relief: The Applicant notes that the 100-foot extension of the Vernal Pool Boundary and associated No Disturb Zone would result in a major redesign or a substantial loss of units. Please refer to B+T's response to the Section 1.2.2 Waiver Request above with respect to all PVPs and CVPs being portrayed on the Plan.



Applicant response: Plans dated 3/23/22 show all PVPs and CVPs except two. VP A North was delineated on 4/1/22 and a small pool just south of VP A South was identified and subsequently delineated on 4/1/22.

B+T Current Response: We request that all delineated CVPs and PVPs, with associated resource area limits, buffer zone, and no disturb and no build zones, be reflected on the revised plan as these boundaries serve as the basis for the dimensional waiver requests.

b) Alternate methods of compliance: Full delineation of the PVPs and CVPs constraining the Site would be required to render a complete evaluation as to whether or not alternate methods of compliance are available. B+T recognizes that alternate means of site access appear to be even more impactful in terms of requiring a crossing of the A-Series BVW or use of Old School Street, if it were available.

Applicant Response: Refer to response to comment (a) above.

B+T Current Response: Acknowledged; we recommend that the plans be updated to reflect these delineations to allow for a more thorough evaluation of implications.

c) Adverse impact of approval: Potential loss of vernal pool habitat under local jurisdiction which extends into the uplands may occur from this design. However, as not all of the vernal pool boundaries have been delineated at this time, it is unclear the extent to which relief would be necessary for this Project, and the associated potential adverse impact from waiver approval.

Applicant Response: Refer to response to comment (a) above.

B+T Current Response: Acknowledged; we recommend that the plans be updated to reflect these delineations to allow for a more thorough evaluation of implications.

| | • | |
|----------------|--|---------------------------------|
| Wetlands Bylaw | any freshwater or coastal wetland; salt | The Applicant is requesting a |
| Section 4.1.1: | marsh; wetmeadow; bog; swamp; vernal | waiver from this section as the |
| Jurisdiction | pool; spring; bank; reservoir; lake; pond; | Department of Environmental |
| | river or stream; beach; dune; estuary; | Protection shall have |
| | coastal bank; lands under any water body; | jurisdiction over vernal pool |
| | land subject to flooding or inundation by | habitat areas. Wetlands |
| | groundwater or surface water; land | Protection Act also does not |
| | subject to tidalaction; coastal storm | protect Isolated wetlands. |
| | flowage or flooding; and | |
| | | |
| | | |



B+T Previous Comment

a) Necessity of relief: The Applicant will require some level of relief as the Project will require Riverfront Area impacts and potential BVW impacts. However, this specific waiver request is structured to request from relief from almost all resource areas recognized by the Bylaw, including those which are not applicable to the Site in question (e.g., land subject to tidal action, coastal bank, etc.). Rather than a blanket waiver to one of the critical operational components of the Bylaw, B+T recommends the Applicant refine this waiver request to specifically call out certain resource areas as noted in the commentary and why this waiver is required to permit the construction and operation of the Project.

Applicant Response: Applicant agrees that this waiver should be revised to specifically call out the necessary resource area. The updated April 5th waiver request list submitted by the Applicant has made this distinction.

B+T Current Response: Acknowledged. The Applicant has revised the waiver request to 4.1.1. to apply to the inclusion of Vernal Pools as a resource area. If a waiver is granted from the Vernal Pool setbacks of the Bylaw, we recommend that the Applicant consider whether or not this waiver request is still required as the PVPs and CVPs are interior of other local-and state-jurisdictional resource areas.

b) Alternate methods of compliance: The Applicant has the opportunity to refine the waiver request as it relates to isolated wetlands and vernal pools, and to demonstrate why these resource areas prevent construction and operation of the Project. Subsequently, alternate methods of compliance can be evaluated.

Applicant Response: As shown on plans dated 3/23/22, the additional locally defined resource areas constrain the site. Adherence to all local bylaws would significantly inhibit the construction of the project as shown on the Plan Set of Record. The updated April 5th waiver list has included a waiver from the aforementioned provisions; and the materials recently submitted demonstrate how the Application is in compliance with MA wetland regulations.

B+T Current Response: We acknowledge that the April 5th Waiver Request has been updated to confine this waiver to Vernal Pools being considered a resource area. We recommend that the Applicant consider whether or not there is a path for the construction of this Project in a manner which still recognizes the jurisdictional status of PVPs and CVPs under the Bylaw. For the waiver requests, it would be helpful for the Applicant to specifically identify what the implications of denial would be for the corresponding waiver request.



c) Adverse impact of approval: The way in which this waiver request is structured is that the Applicant is seeking a waiver from all wetland resource areas subject to local jurisdiction as listed in Section 4.1.1 of the Bylaw—which includes *all* resource areas with the exception of Riverfront Area (Section 4.1.2). This would essentially render the Project subject only to review pursuant to the Act.

Applicant Response: Please refer to the updated April 5th waiver list for the requested waiver refinements.

B+T Current Response: Acknowledged. This section has been revised to further specify from which resource areas relief is being requested.

Wetlands Bylaw Section 4.4: Jurisdiction and Presumption Unless the applicant demonstrates by clear and convincing evidence that a significant adverse effect will not occur, it shall be presumed that significant adverse effects will result from any alteration within: 4.4.1 - a Resource Area, other than land subject toflooding or inundation by groundwater, or surface water or coastal storm flowage or flooding;

4.4.2 - 30 feet of the edge of any salt marsh, freshwater wetland or vernal pool; or

4.4.3 - 30 feet of the top of any coastal or inland bank

4.4.1 – The Applicant requires this waiver to allow for a sewer pipe to cross the resource area to provide access to the rear leaching field. The Applicant will NOT need this waiver if the Town allows the Applicant to connect to municipal sewer.

4.4.2 – The Applicant requires this waiver to allow for work to occur within 30 feet for sewer pipe crossing mentioned above. The Applicant will NOT need this waiver if the Town allows the Applicant to connect to municipal sewer.

4.4.3 – only applicable if there is a section of intermittent stream flowing through the wetland to be altered, in which case the Bank would need to be delineated



B+T Previous Comment

a) Necessity of relief: With respect to resource area impacts (Section 4.4.1), Riverfront area and potential (depending on availability of municipal sewers) BVW impacts appear to be required to achieve the Project design. Similarly, relief from the 30-foot No Disturb Zones (Sections 4.4.2 and 4.4.3) would also be required to perform the necessary crossings.

Applicant Response: A waiver from Section 4.4.3 is no longer needed as the Applicant will be connecting to municipal sewer. However, sections 4.4.1 and 4.4.2 are needed for construction of the stormwater bioretention area outfall.

B+T Current Response: Acknowledged. However, we note that the April 5th Waiver Requests does not include Section 4.4.1, only Section 4.4.2 and request that the Applicant update accordingly.

b) Alternate methods of compliance: Unless an off-site upland route for the wastewater line is available to the Applicant, there does not appear to be another alternative for wastewater siting on-site given the configuration of the available uplands. Similarly, from a site access standpoint, it does not appear that the Applicant could shift the site entrance outside of the Riverfront Area without encroaching into the A-Series BVW.

Applicant Response: Wastewater line is no longer proposed; B&T is correct in that the site entrance cannot be moved or else there would be permanent impacts to BVW. The analysis will be included in the NOI submittal to the MCC under the State Wetlands Protection Act.

B+T Current Response: Acknowledged. The Applicant is no longer proposing the wastewater line through the A Series BVW.

c) Adverse impact of approval: Given the snow cover at the time of the field review, it is unknown if relief from Section 4.4.3 would be necessary, and if so, Bank would need to be individually delineated as the Applicant notes. Collectively, waivers from Sections 4.4.1, 4.4.2, and 4.4.3 do not appear to signify adverse impact but will require conformance with the inland resource area performance standards of the Act when undergoing review before the MCC. Conformance with these performance standards will require additional documentation than what is included in the Comprehensive Permit Application (e.g., Riverfront Area Alternatives Analysis, Wildlife Habitat Assessment (depending on the context of Vernal Pool Habitat impacts), potentially stream crossing standards, etc.).



Applicant Response: A waiver of Section 4.4.3 is no longer necessary as the Applicant will be connecting to municipal sewer. As such a wetland crossing/ BVW impact would no longer be required. A wildlife habitat assessment is being prepared and will be submitted during the Comprehensive Permit public hearing process.

B+T Current Response: Acknowledged. Additionally, no such Bank was observed within the A Series BVW proximate to the former directional drilling location.

Wetlands Bylaw Section 6.1: Applications and Fees Except as provided in Section 5 hereof, a written NOI application shall be filed with the ConCom to prior to performing any activity affecting a Resource Area. The NOI shall include such information and plans as are deemed necessary by the ConCom to describe proposed activities and their effects on the Resource Area or Resource Area Buffer Zone. No activities shall commence without receiving and complying with a permit issued pursuant to this By-Law

This waiver relates to a procedural process. To the extent it requires additional burden beyond what is required in the Wetlands Protection Act, we would be asking for a waiver.

B+T Previous Comment The relief requested to Section 6.1 appears general in nature and regarding the permitting process. This section of the Bylaw is the regulatory mechanism which requires that an Order of Conditions (OOC) under the Bylaw be issued prior to work commencing within the MCC's jurisdiction.

a) Necessity of relief: Regardless of whether this waiver is granted, an OOC issued by the Commission under the Act will be required for this Project. An OOC is a state permit issued by the Commission or, upon appeal, by MassDEP through a Superseding Order of Conditions (SOC) and is necessary for work within the 100-foot Buffer Zone, the potential BVW crossing, and for work within the 200-foot Riverfront Area. The Applicant is requesting a waiver from Bylaw requirements/standards that are in excess of those required by the Act, which seems to be in essence requesting a waiver from the full Bylaw. We recommend that the Applicant specify why such a broad waiver is necessary to construct and operate the Project.

Applicant Response: Pursuant to G.L. c. 40B. a formal Order of Conditions will be obtained under the WPA exclusively. The ZBA is being asked to review all local wetland and environmental considerations as part of the Comprehensive Permit process

B+T Current Response: Acknowledged. We understand that through the waiver process it is the Applicant's intent to only require an OOC under the standards of the Act. We recommend the Applicant consider whether or not all of the waivers listed therein are comprehensive enough to not require any coverage for an OOC under the bylaw.



b) Alternate methods of compliance: Due to the fact that an OOC will be required under the Act, the Applicant has the opportunity to file concurrently for a state and local OOC. This concurrent filing is a common approach for wetland permitting in communities with a local wetland bylaw or ordinance. The most readily available alternative is to simply file concurrently and instead specify this waiver request to the standards of the Bylaw which specifically would prevent construction and operation of the Project.

Applicant Response: Applicant is only required to file under the WPA for an OOC from the MCC. As a 40B project, review under local bylaw is part of 40B process.

B+T Current Response: We recommend that clarification from Town Counsel be provided as to whether or not the waiver from the Bylaw is inherently allowed by-right through the Chapter 40B Comprehensive Permit Process or if the Applicant still carries the burden of proof that there shall be no adverse environmental impacts.

c) Adverse impact of approval: A wholesale waiver to Section 6.1 of the Bylaw could result in an inadvertent circumvention of the Bylaw itself as this addresses the requirement of a filing itself and the ability of the MCC to request information to perform a complete review. If the Proponent's concern is the discretionary language with regard to the information the MCC may request, then we note for the record that the Act mirrors this language throughout its implementing regulations. For example, the Commission has the ability to ask for materials:

(310 CMR 10.04) – Definition of 'Plans': Plans means such data, maps, engineering drawings, calculations, specifications, schedules and other materials, if any, deemed necessary by the issuing authority to describe the site and/or the work, to determine the applicability of M.G.L. c. 131, § 40 or to determine the impact of the proposed work upon the interests identified in M.G.L. c. 131, § 40. (See also General Instructions for Completing Notice of Intent (Form 3) and Abbreviated Notice of Intent (Form 4).) Emphasis added.

Applicant Response: The applicant will comply with requests from the MCC to the greatest extent feasible during the NOI permitting process under the MA Wetlands Protection Act.

B+T Current Response: Acknowledged. We understand that it is the Applicant's intent to file only under the Act and its regulations.



| Wetlands Bylaw | This entire section grants the Commission | This waiver relates to a |
|----------------|--|-------------------------------|
| Section | authority to discretionarily deny the project. | procedural process. This |
| 9: Permits and | | section requires additional |
| Conditions | | burden and higher a standard |
| | | beyond what is required in |
| | | the Wetlands Protection Act, |
| | | we would be asking for a |
| | | waiver. For example, an |
| | | Alternative Analysis is |
| | | required (among many other |
| | | things) under the local bylaw |
| | | and not required under the |
| | | WPA |

B+T Previous Comment

a) Necessity of relief: Section 9 of the Bylaw is multifaceted and speaks to additional permitting requirements, the extent of the Commission's discretionary powers in permitting decisions, as well as several procedural/operational processes. B+T concurs that there are components of Section 9 which are suitable for a waiver request, although we caution against a blanket waiver to avoid a procedural misstep or inadvertent circumventing of the local permitting process. For example, while the Applicant may appropriately request a waiver to Section 9.10 which speaks to additional wildlife habitat studies beyond those required by the Act, it may not be appropriate to waive Section 9.12 et seq which relate to permitting procedures such as expiration dates.

Applicant Response: Permits and approvals are to be granted pursuant to G.L. c. 40B. The Applicant is requesting waivers from certain sections of the Wetlands Bylaw and will be filing a NOI under the MA WPA only.

B+T Current Response: B+T understands that the Applicant carries the burden of demonstrating that the granting of these waivers will not have an adverse environmental impact.

b) Alternate methods of compliance: B+T recommends that the Applicant specifically list which provisions of Section 9 of the Bylaw are requested to be waived in relation to allowing the construction and operation of the Project. We note for the record that additional documentation will be required for the Project by the Act, such as an Alternatives Analysis for Riverfront Area impacts.



Applicant Response: The applicant is requesting a waiver from the entire section as described above. The applicant team will submit all necessary information and plans pursuant to the WPA as part of the NOI filing with the MCC under the MA Wetlands Protection Act.

B+T Current Response: Granting of this waiver would remove the majority, if not all, of the local filing requirements of the Bylaw, which appears to be the Applicant's intent with the waiver request.

c) Adverse impact of approval: This can be evaluated once the waiver request is refined. At a minimum the Town may request the documents related to the appropriate resource area performance standards of the Act which are mirrored by the Bylaw. For example, an Alternatives Analysis for Riverfront Area impacts will need to be provided in conformance with the Riverfront Area performance standards (310 CMR 10.58(4)(c)).

Applicant Response: Please refer to refinements included In the April 5th waiver request list. Wetlands Regulations

B+T Current Response: Acknowledged. The Applicant is requesting a waiver from the entirety of Section 9 of the Bylaw. B+T recommends the Applicant further consider if there is a scenario where an OOC under the Bylaw could be sought that would not jeopardize the feasibility of the Project.

| Wetlands | |
|---------------|--|
| Regulations | |
| Section 2.18: | |
| Definitions | |
| | |

"No Disturb Zone" means the thirty (30) feet horizontally landward of those Resource Areas included in Sections 2.18.1and 2.18.2 in which there shall be no Alteration. The No Disturb Zone includes the area thirty (30) feet horizontally landward of: 2.18.1 - the edge of any salt marsh, freshwater wetland or vernal pool; or 2.18.2 - the top of coastal bank, or the top of the bank of any stream or river

The Applicant requires this waiver to allow for a sewer pipe to cross the resource area to provide access to the rear leaching field. The Applicant will NOT need this waiver if the Town allows the Applicant to connect to municipal sewer.

B+T Previous Comment

a) Necessity of relief: If a tie-in to the municipal sewer system is not available, then at least temporary wetland impacts will be required to achieve the noted connection given the configuration of the available uplands. However, the requested waiver is from the definitions section, which does not in and of itself impose requirements. Therefore, we recommend that the Applicant evaluate whether the intended waiver request is instead from Sections 4.1 (which disallows certain alterations) and 4.4 (which specifies that adverse effect is presumed for alteration within 30 feet of certain resource areas).



Applicant Response: Please refer to the April 5th waiver request list. The Applicant is proposing to connect to municipal sewer eliminating the need to cross a resource area with a sewer line.

B+T Current Response: If municipal sewer connection is available, the Applicant will no longer be requesting this waiver.

b) Alternate methods of compliance: If routing the pipe off-site or connecting with municipal sewer is not achievable, then an alternate method of compliance does not appear feasible given the anticipated size of the on-site treatment system to accommodate the number of proposed units.

Applicant Response: The project is now connecting to municipal sewer.

B+T Current Response: B+T acknowledges that the Project now proposes connecting to the municipal sewer system.

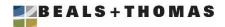
c) Adverse impact of approval: The Act provides the MCC with the ability to permit resource area disturbances subject to specific performance standards. Impacts will need to be quantified in terms of the temporality of impacts (permanent or temporary), and how they will be either replicated (if permanent) or restored (if temporary). We recommend that the Applicant clarify if and how they will restore the BVW and No Disturb Zones to predisturbance conditions.

Applicant Response: The Applicant team will clarify the temporary and permanent impacts and restoration/mitigation efforts as part of the NOI process before the MCC under the MA Wetlands Protection Act.

B+T Current Response: Our original comment largely related to previously proposed wetland impacts, which have been eliminated with the connection to municipal sewer.

Bylaw and Regulation Comments

2. The Applicant has not requested a waiver from the 50-foot No Build Zone as defined in Section 2.17 of the Bylaw's Regulations. B+T understands that the applicability of this No Build Zone may not be necessary if a waiver is granted to the 100-foot boundary extension to the MAHW of PVPs and CVPs. However, if this waiver request is needed, B+T recommends that the tabulated waiver requests be updated accordingly.



Applicant Response: Please refer to the April 5th updated waiver list.

B+T Current Response: Acknowledged. The Applicant has updated the Waiver Request list to include these jurisdictional setbacks.

3. If BVW impacts associated with the directional drilling of the wastewater line are not temporary in nature, then wetland replication will be required under the Act and the Bylaw. If the design scenario envisions permanent impacts, we note that Section 9.4 of the Bylaw's Regulations requires a higher threshold of replication than what is required by the Act (unless a waiver is granted).

Applicant Response: As shown on updated plans dated 3/23/22 and narrative dated 3/25/22, the applicant plans to connect to municipal sewer, therefore no BVW impact is required or proposed.

B+T Current Response: Acknowledged. Since connection to municipal sewer is proposed, a further analysis of BVW impacts for directional drilling is unnecessary.


4. If a waiver to the 100-foot boundary extension of Vernal Pool boundary is not granted, the Applicant will be required to provide an Alternatives Analysis pursuant to the Vernal Pool Performance Standards in Section 9.7 of the Bylaw's Regulations.

Applicant Response: Please refer to refinements included in the April 5th updated waiver list. The Applicant's consultants will demonstrate that the project will not have an adverse impact on CVP or other jurisdictional resource areas

B+T Current Response: B+T understands from this verbiage that a quantification of impacts on the CVP and other jurisdictional resource areas is forthcoming. We encourage the Applicant to consider the ways in which compliance with local requirements, such as the aforementioned Alternatives Analysis, can be included in the supplemental information to the Town.

5. The Applicant requests a waiver to Section 4.4.2 of the Bylaw as tabulated above. We note that this waiver request should also address Section 10 of the Bylaw's Regulations, which also provides language establishing the 30-foot No Disturb Zone and 50-foot No Build Zone.

Applicant Response: Please refer to refinements included in the April 5th updated waiver list. The Applicant's consultants will demonstrate that the project will not have an adverse impact on CVP or other jurisdictional resource areas



B+T Current Response: Acknowledged. The Waiver Request has been updated to request relief from Section 10.

6. It appears that the Site's hydrology as well as that of wetland resource areas may change due to increases in peak rates of runoff in the post-Project condition as compared to existing conditions. B+T notes that Section 2.2.2 of the Bylaw includes specific language for interpreting alterations with relation to drainage, flow patterns, flood retention, etc.

Applicant Response: A revised drainage report prepared by Allen & Major Associates, Inc., dated 3/23/22 has been submitted to the town and the ZBA.

B+T Current Response: B+T recommends that the Applicant consider whether or not a Waiver is also required from Section 2.2.2 of the Bylaw or provide some additional commentary on changes to drainage or flow patterns, particularly in the areas where the A Series wetland is used a design point in the drainage analysis.

Wetland Resource Area Comments

7. Quantification of the proposed resource area impacts will be required prior to filing with the MCC. B+T recommends that these resource area impacts be quantified during this permitting stage to facilitate Project evaluation.

Applicant Response: The proposed resource area impacts will be quantified as part of the filing of the NOI under the Wetlands Protection Act with the MCC.

B+T Current Response: Acknowledged.

8. Quantification of the total on-site Riverfront Area and proposed impacts within the inner and outer 100 feet of Riverfront Area has not been provided at this time. Prior to submission to the MCC, these impact numbers will need to be itemized to assess compliance with the Riverfront Area performance Standards (310 CMR 10.58 et seq).

Applicant Response: Riverfront area and associated impacts will be quantified, and compliance assessed with the relevant performance standards as part of the filing of the NOI under the Wetlands Protection Act with the MCC.

B+T Current Response: Acknowledged.



> An Alternatives Analysis pursuant to 310 CMR 10.58(4)(c) will need to be included in supporting documentation when the Project is reviewed by the MCC, regardless of whether or not a waiver to the Alternatives Analysis required under the Bylaw is granted.

Applicant Response: Applicant team will provide any necessary alternatives analysis pursuant to 10.58(4)(c) as part of the filing of the NOI under the Wetlands Protection Act with the MCC.

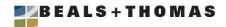
B+T Current Response: Acknowledged.

10. There are Critical Areas present on and proximate to the Site, including the watershed to a Coldwater Fishery and to the PVPs and CVPs. We recommend that the Applicant provide information as to how the Project will avoid impacts to these Critical Areas. Sawmill Brook, the designated Coldwater Fishery, according to the MA Division of Fisheries and Wildlife, is one of the few remaining waterways in northeastern Massachusetts with adequate water quality (namely temperature) to support a wild brook trout population. Such evaluation should include but not be limited to evaluation of potential water quality, including thermal, impacts to the brook from the stormwater and wastewater systems, for example, or avoidance thereof. If impacts are unavoidable, the Applicant should demonstrate why the need for this affordable housing Project outweighs such impacts.

Applicant Response: A revised drainage report prepared by Allen & Major Associates, Inc., dated 3/23/22 has been submitted to the town and the ZBA. The Applicant's consultants will demonstrate that the project will not have an adverse impact on CVP or other jurisdictional resource areas.

B+T Current Response: We acknowledge that the revised March 23, 2022 drainage report has been provided. However, will the Applicant undertake any additional hydrologic analyses to identify and potentially mitigate impacts to Critical Areas? We also understand that the revised drainage report investigates Wetland Series A as a design point, but have the other PVPs and CVPs been investigated individually to ascertain pre- and post-development hydroperiods?

11. Not all of the vernal pool boundaries constraining the development area are shown or delineated on the Plans. As much of the conversation surrounding the waiver request is based on the boundary of vernal pools as expanded by the Bylaw, these boundaries should be delineated to fully understand the necessity of the waiver request.



Applicant Response: The vernal pools to the north and west of the site have been delineated and shown on site plans dated 3/23/22. The remaining 2 PVPs (VP A North and a VP south of VP A South) were delineated on 4/1/22 and will be shown on a future plan.

B+T Current Response: Not all of the PVP delineations are shown on the submitted plan set at this time. We recommend that the plans be updated to reflect the newly delineated PVPs.

For planning purposes, B+T generally agrees with the approximation of Vernal Pool A North's southwest boundary (closest to the proposed wastewater line). Based on our field reconnaissance, there appears to be an elevated landform within the BVW between flags A27 and A50 that divides the vernal pool boundary from the southwest portion of the wetland system. This elevated landform is vegetated with mature eastern hemlock (*Tsuga canadensis*) and yellow birch (*Betula alleghaniensis*). B+T recommends that the unflagged vernal pool boundaries be delineated to the extent that they constrain the Project.


Applicant Response: This vernal pool boundary was delineated on 4/1/22 and can be shown on an updated plan set.

B+T Current Response: B+T recommends that this delineation be reflected on an updated plan set.

12. During the February 9, 2022 site visit, it was mentioned that the C-Series upland feature was determined to not qualify as ILSF. B+T recommends that the supporting ILSF calculations be provided to the Town to document that this feature does not qualify as a wetland resource area pursuant to 310 CMR 10.57 *et seq*. Based on the conditions of the soil and surrounding vegetation, B+T concurs that this topographic depression does not appear to qualify as an Isolated Vegetated Wetland.

Applicant Response: The C-series feature was already determined by Goddard and confirmed by Michael DeRosa, the Peer reviewer during the ANRAD phase, and accepted with the issuance of the ORAD.

B+T Current Response: The ORAD specifies that not all wetland resource areas onsite were investigated (See Findings of Fact No. 2), nor were ILSF calculations provided for the potential C Series feature. Although we acknowledge that this area was not holding any water in recent site visits (April 22, 2022), true confirmation that this area is not ILSF requires an engineering calculation, as noted in Goddard Consulting, LLC's Wetland Delineation Report dated November 27, 2019.



13. The Federal Emergency Management Agency's (FEMA) Flood Insurance Rate Maps (Panel Nos. 25009C0432G and 24009C0434G) depict a flood zone (Zone A; Base Flood Elevation Unknown) bounding the Property to the north. B+T recommends that the Applicant provide information evaluating whether a flood study is necessary to determine if the Zone A constrains the Property and reflect on the Plans.

Applicant Response: The FEMA flood zone A is shown on updated plans dated 3/23/22.

B+T Current Response: We acknowledge that the FEMA Zone A line has been transposed on the plan set. However, we recommend that the rationale for not performing a flood study be provided as the Zone A is not set to a specific elevation in the FEMA mapping.

14. A number of wetland flags are missing in the field or have fallen. We find that this is common for a wetland delineation that is a few years in age. As we are in general agreement with the wetland boundary where flags were missing (as referenced in the ORAD), B+T recommends that any absent flagging be re-hung prior to construction.

Applicant Response: The missing wetland flags can be re-hung prior to construction.

B+T Current Response: Acknowledged.

15. Based on our February 9, 2022 field review, it appears that an intermittent stream flows south from the B-Series wetland which is currently mapped as ILSF and a CVP. It appears that this intermittent stream feature was originally delineated as part of the ORAD process (Plan Date September 21, 2020 from Allen & Major Associates, Inc.) with flags B-14 through B-24, but does not appear to be explicitly indicated in the ORAD as confirmed. We recommend that the Bank of this intermittent stream exiting the wetland system be accounted for as part of the contemporary delineation. We further recommend that this B-Series wetland resource area be recognized on the plans as BVW given its association with this surface water feature (see 310 CMR 10.55(2)(a).

Applicant Response: This area is in the very southern portion of the site and is currently shown on plans using the accepted lines from the ORAD. The proposed project will not impact this area.



B+T Current Response: We acknowledge that the B Series resource area and its associated Buffer Zone are outside of the limit of disturbance proposed with this Comprehensive Permit. We note for the administrative record that unidirectional flow south of the WF-B Series feature was observed on our February 9th and April 9th site visits, which may suggest that this wetland is BVW and not only an ILSF/Isolated Wetland. However, additional evaluation as to whether the channel connects to the wetland would be necessary to determine, which is not necessary given the location of this area in relation to the Project, and since this area will be held in conservation as part of the Project.

Development Plans and Additional Site Comments

16. Based on the plan notes (Sheet C-104), directional drilling appears to be the preferred option for crossing the A-Series BVW. Will this drilling require disturbance to the surface of the BVW? Will the potential for ledge or glacial erratics impact the viability of directional drilling? And if drilling is the confirmed strategy, will this impact the subsurface hydrology of the BVW with relation to the Vernal Pool Habitat?

Applicant Response: The project now proposes to connect to municipal sewer; therefore the impacts referenced are no longer applicable.

B+T Current Response: Acknowledged.

17. Given the significant presence of PVPs and CVPs within and bounding the Property, we recommend the Applicant consider time-of-year restrictions for certain activities which may impact Vernal Pool Habitat, such as the directional drilling of the A-Series BVW.

Applicant Response: The Applicant believes there is no basis for a time-of-year construction restriction based upon the proposed design and transition to municipal sewer.

B+T Current Response: Given the significant presence of CVPs and PVPs within and surrounding the locus, including proximate to proposed work, B+T recommends the Applicant provide information documenting why time-of-year restrictions are or are not necessary for certain construction activities proximate to the CVPs and PVPs.



18. B+T recommends that the Applicant include an invasive species management plan with respect to the Japanese knotweed (*Fallopia japonica*) on-site. Sheet C-101 (the Erosion Control Plan) denotes soil stockpiles to be centrally located on-site. If soil material from the proposed construction entrance (near the knotweed growth) is stored in these stockpile locations and handled elsewhere on-site, there is an opportunity for the knotweed to propagate in other portions of the Site that are undisturbed by this noxious species in pre-project conditions. These rhizomes are relatively disturbance tolerant and can spread vigorously when translocated.

Applicant Response: The applicant will provide an invasive species management plan (ISMP) as a condition of the Comprehensive Permit or as part of the overall NOI submittal to the MCC under the MA Wetlands Protection Act.

B+T Current Response: Acknowledged.

19. We recommend that the Applicant evaluate whether snow storage areas can be maintained outside of areas subject to Conservation Commission jurisdiction, particularly the Riverfront Area and vernal pool areas.

Applicant Response: As shown on the plans dated 3/23/22, sheet C-106 shows snow storage areas. No snow storage is planned to be stored in Riverfront Area. Please see the Memo from Allen & Major Assoc. dated 3/24/22 regarding snow storage on-site.

B+T Current Response: Acknowledged. The plans have been updated to address snow storage with relation to resource areas.

20. We recommend that the Applicant consider using native non-cultivars in the landscape design, but at a minimum that only native non-cultivars be planted within areas subject to Conservation Commission jurisdiction.

Applicant Response: The Applicant will reflect this request to the greatest extent possible as part of any landscaping plans submitted to the WCC during the NOI process. The majority of the proposed plantings shown on the current plan are native or native cultivars.

B+T Current Response: Acknowledged.



21. As noted in our Engineering peer review letter dated March 4, 2022, we understand that the wastewater treatment facility will be subject to review by the Board of Health. We recommend that the Applicant provide documentation or confirmation that the wastewater treatment facility will meet applicable regulatory requirements, particularly with regard to water quality.

Applicant Response: The wastewater treatment facility is no longer part of the project. The project now proposes to connect to municipal sewer.

B+T Current Response: Acknowledged.

22. We recommend that the Applicant provide documentation indicating that the hydrology of the vernal pools will not be altered by the Project.

Applicant Response: As it relates to the stormwater management system, the system has been designed to match the existing drainage patterns and volumes to the maximum extent possible. A hydrological study is no longer required as the leaching fields have been eliminated from the proposed infrastructure design.

B+T Current Response: Our original comment pertaining to the hydrology of the vernal pools was not limited to the leaching fields and should be interpreted as changes to groundwater recharge and overland flow. At a minimum we recommend the Applicant consider how treating the A Series Wetland as a singular design point may differ in interpreting the vernal pool hydrology as discrete entities in the overall watershed.

23. We recommend that the Applicant document the need for both leaching areas, and if two are necessary, evaluate whether the southeasterly field can be relocated to the main limit of work. If not, the plans should be updated to reflect the impacts associated with the leaching field, which are not currently shown (e.g. tree clearing, grading).

Applicant Response: The leaching fields are no longer needed since project is now proposing to connect to municipal sewer.

B+T Current Response: Acknowledged.

24. We recommend that the viewport of Sheet L-200 be updated to depict the full limit of work, in order to ensure understanding of where lawn vs. meadow mix is proposed.



Applicant Response: Updated landscape plans will depict lawn vs. meadow mix. The current viewport encompasses the proposed development area. Areas outside the developed area will remain in the existing natural condition.

B+T Current Response: B+T understands that these revisions are forthcoming.

25. We recommend that the Applicant describe how wildlife corridors are being maintained, or if they are not, evaluate maintaining wildlife corridors across the Site, particularly between the southerly wetland system and northerly Sawmill Brook system.

Applicant Response: The wildlife study will identify and quantify wildlife corridors, and provide an evaluation of the corridors, if present.


B+T Current Response: The aforementioned wildlife study is ongoing at the time this response letter is generated. B+T anticipates providing a separate review letter documenting our findings of the wildlife habitat evaluation once available.

26. We recommend that the Shadow Studies depicted on Sheet A800 also show existing conditions as well as sensitive environmental receptors (vernal pools, Sawmill Brook) to facilitate evaluation of potential impacts.

Applicant Response: The Project Architect is preparing an updated shadow study which will show no adverse impacts to jurisdictional areas.

B+T Current Response: We understand that this revision is forthcoming.

We thank you for the opportunity to assist the Town of Manchester-by-the-Sea with the environmental review of this Chapter 40B Comprehensive Permit. Should you have any questions, please do not hesitate to contact our office.



Very truly yours,

BEALS AND THOMAS, INC.

Stacy H. Minihane, PWS

Senior Associate

Andrew Gorman, CESSWI

Senior Environmental Planning Specialist

Matthew Cote, PE, SITES AP, ENV SP Senior Civil Engineer

AMG/mc/shm/djl/aak/mac/334000LT002

