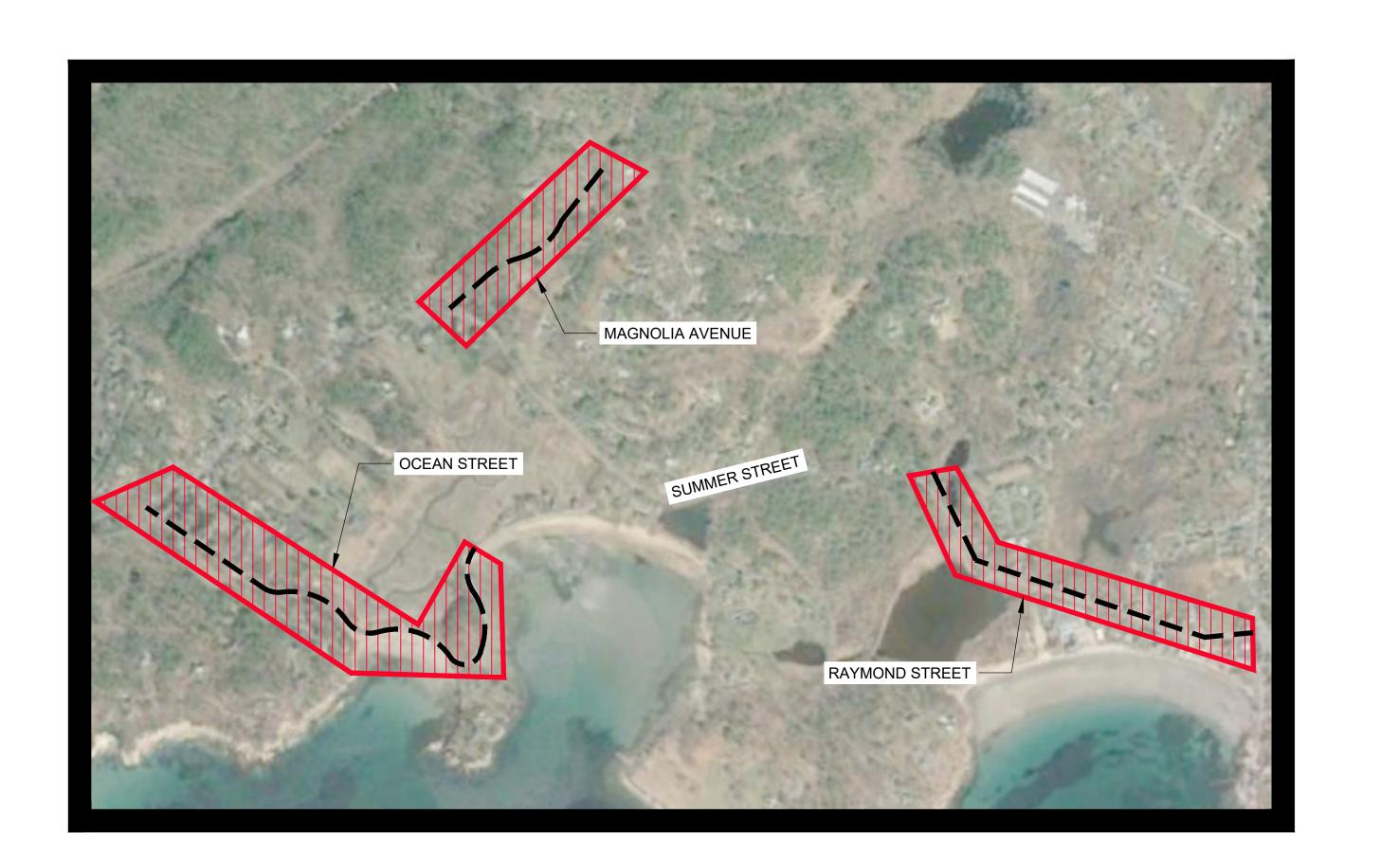
2019 WATER MAIN IMPROVEMENTS PROJECT FOR

OCEAN STREET, MAGNOLIA AVENUE & RAYMOND STREET

MANCHESTER BY THE SEA, MA JULY 2019



NODTL



141 PINE STREET DANVERS, MA 0192 WWW.gobobrek.COM

MANCHESTER DPW 10 CENTRAL STREET MANCHESTER BY THE SEA, MA 01944

CLIEN

2019 WATER MAIN IMPROVEMENTS

T NOJECT INI O

REV DESCRIPTION DAT

OTAMD.

COVER SHEET

SHEET NAM

C-000

SHT NO:

DR BY: BTP CHK BY: JPB

PROJ NO: 18-014 DATE: JULY 2019

- BASE MAPPING OF THE PROJECT SITE HAS BEEN TAKEN FROM THE MANCHESTER BY THE SEA, GIS SYSTEM.
- 2. CONTRACTOR IS TO NOTIFY ENGINEER IMMEDIATELY OF ANY DISCREPANCIES PRIOR TO PROCEEDING WITH PROPOSED WORK.
- 3. THIS PLAN DOES NOT NECESSARILY DEPICT THE EXACT LOCATION AND SIZE OF ALL UTILITIES WHICH MAY EXIST AT THIS TIME INSIDE OR OUTSIDE OF EXISTING OR PROPOSED BUILDINGS, ON THE SUBJECT PROPERTY, WITHIN
- 4. THE ADJACENT ABUTTER(S) MUST BE NOTIFIED TWO WEEKS PRIOR TO MOBILIZATION ON A STREET AND 48 HOURS PRIOR TO A SCHEDULED

THE STREET RIGHT-OF-WAY, OR ON ABUTTING LOTS.

- 5. CUTTING AND CAPPING FOR SAID UTILITIES AND REMOVAL/ABANDONMENT/CAPPING BEYOND THE PROPERTY LINE SHALL BE AS PER INSTRUCTED BY THE RESPECTIVE UTILITY COMPANY.
- 6. THE CONTRACTOR IS RESPONSIBLE FOR VERIFYING AND RECORDING THE EXACT LOCATION OF EACH PROPOSED UTILITY CONNECTION.
- 7. CONTACT THE TOWN OF MANCHESTER BY THE SEA FOR THE MARKING OF MANCHESTER MUNICIPAL UTILITIES, CONTACT DIG-SAFE AT 1-888-344-7233 OR 1-800-322-4844 AT LEAST 72 HOURS PRIOR TO EXCAVATION.
- 8. DURING EXCAVATION AND CONSTRUCTION OF PIPES AND STRUCTURES, TRENCHES MUST BE ADEQUATELY BRACED AND PROTECTED AGAINST
- 9. ALL CEMENT LINED DUCTILE IRON PIPE TO BE INSTALLED WITH POLY WRAP PER SPECIFICATIONS.
- 10. ALL FITTINGS TO BE WAX TAPED PER SPECIFICATIONS.
- 11. ALL HARDWARE ON OCEAN & RAYMOND STREET TO BE SS304.
- 12. PROPOSED WATER MAIN TO BE INSTALLED WITHOUT USE OF TEMPORARY BYPASS PIPING. ONE 8-HOUR SHUTDOWN WILL BE PERMITTED FOR EACH CONNECTION TO EXISTING WATER MAIN.
- 13. SILT SOCKS TO BE INSTALLED IN 200' LENGTHS ALONG OCEAN STREET WITHIN THE CURRENT WORK ZONE. CONTRACTOR SHALL REMOVE AND RELOCATE/REPLACE SILT SOCKS AS REQUIRED DURING CONSTRUCTION.
- 14. EXISTING WATER MAINS SHALL BE ABANDONED BY CUTTING AND CAPPING, UPON TESTING & ACCEPTANCE OF NEW WATER MAINS.
- 15. INSTALL TEMPORARY TRENCH PAVEMENT FOLLOWED BY MILL & OVERLAY IN SPRING 2020 PER SPECIFICATIONS.



RESOURCE AREA LEGEND

COASTAL BANK

30' COASTAL BANK NO DISTURB

50' COASTAL BANK NO BUILD

100' COASTAL BANK BUFFER

BORDERING VEGETATED WETLAND

30' BVW NO DISTURB ZONE

50' BVW NO BUILD ZONE

100' BVW BUFFER ZONE

RIVER BANK

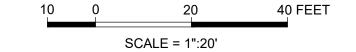
100' RIVERFRONT AREA

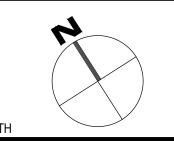
200' RIVERFRONT AREA

FEMA 100-YEAR FLOOD

RESOURCE AREA SEPARATOR

PROPOSED BEND CONNECT TO EXISTING PROPOSED WATER SERVICE — WATER SERVICE (1) 1" CURB STOP & BOX 1) 1" CURB STOP & BOX (1) 1" CORPORATION (1) 1" CORPORATION (1) 1" UNION 20LF OF 1" COPPER TUBING (1) 1" UNION PROPOSED WATER SERVICE —
(1) 1" CURB STOP & BOX 20LF OF 1" COPPER TUBING — PROPOSED 8" CLDI PROPOSED 8" GATE -WATER MAIN W/ POLY 20LF OF 1" COPPER TUBING PROPOSED WATER SERVICE (1) 1 ½ " CURB STOP & BOX (1) $1\frac{1}{2}$ " CORPORATION (1) $1\frac{1}{2}$ " UNION 20LF OF $1\frac{1}{2}$ " COPPER TUBING PROPOSED BEND OCEAN STREET PROPOSED BEND TEST PIT TO CONFIRM -ABANDON EXISTING TIE-IN LOCATION 6" WATER MAIN ABANDON EXISTING WATER SERVICE PROPOSED WATER SERVICE -(1) 1" CURB STOP & BOX (1) 1" CORPORATION CONNECT TO EXISTING (1) 1" UNION 33LF OF 1" COPPER TUBING 6" WATER MAIN TEMPORARY TRENCH PAVEMENT FOLLOWED BY CURB TO CURB MILL& OVERLAY IN SPRING 2020. SEE NOTE 15. (1) 8"X6" REDUCER (1) 6" SOLID SLEEVE,& 10LF OF 6" CLDI APPROXIMATE — PROPERTY LINE, TYP.





BOBREK

141 PINE STREET DANVERS, MA 01923 WWW.gobobrek.COM

MANCHESTER DPW 10 CENTRAL STREET MANCHESTER BY THE SEA, MA 01944

IENT

2019 WATER MAIN IMPROVEMENTS

DATE

DESCRIPTION

DATE

OCEAN ST.

WATER MAIN

CLIEET NAME

C-100

SHT NO:

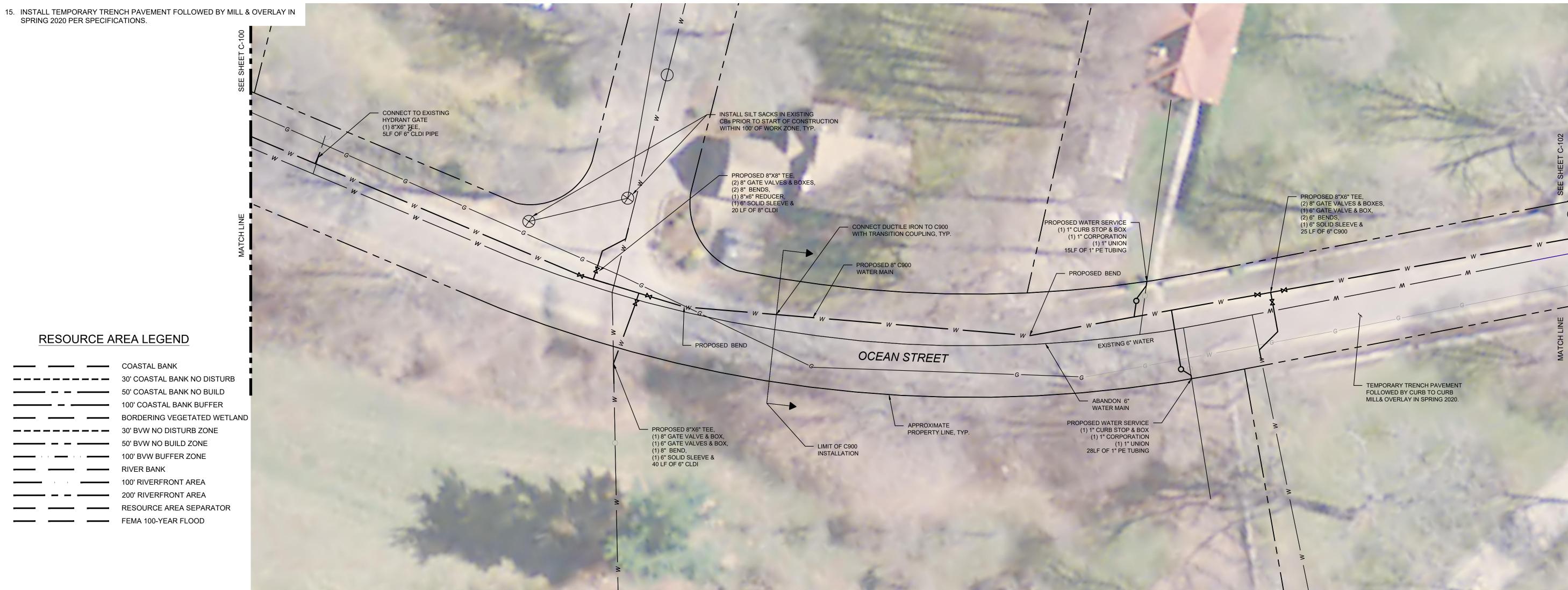
DR BY: BTP

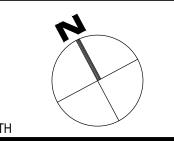
CHK BY: JPB

PROJ NO: 18-014

DATE: JULY 2019

- 1. BASE MAPPING OF THE PROJECT SITE HAS BEEN TAKEN FROM THE MANCHESTER BY THE SEA, GIS SYSTEM.
- CONTRACTOR IS TO NOTIFY ENGINEER IMMEDIATELY OF ANY DISCREPANCIES PRIOR TO PROCEEDING WITH PROPOSED WORK.
- THIS PLAN DOES NOT NECESSARILY DEPICT THE EXACT LOCATION AND SIZE OF ALL UTILITIES WHICH MAY EXIST AT THIS TIME INSIDE OR OUTSIDE OF EXISTING OR PROPOSED BUILDINGS, ON THE SUBJECT PROPERTY, WITHIN THE STREET RIGHT-OF-WAY, OR ON ABUTTING LOTS.
- 4. THE ADJACENT ABUTTER(S) MUST BE NOTIFIED TWO WEEKS PRIOR TO MOBILIZATION ON A STREET AND 48 HOURS PRIOR TO A SCHEDULED
- 5. CUTTING AND CAPPING FOR SAID UTILITIES AND REMOVAL/ABANDONMENT/CAPPING BEYOND THE PROPERTY LINE SHALL BE AS PER INSTRUCTED BY THE RESPECTIVE UTILITY COMPANY.
- 6. THE CONTRACTOR IS RESPONSIBLE FOR VERIFYING AND RECORDING THE EXACT LOCATION OF EACH PROPOSED UTILITY CONNECTION.
- 7. CONTACT THE TOWN OF MANCHESTER BY THE SEA FOR THE MARKING OF MANCHESTER MUNICIPAL UTILITIES, CONTACT DIG-SAFE AT 1-888-344-7233 OR 1-800-322-4844 AT LEAST 72 HOURS PRIOR TO EXCAVATION.
- 8. DURING EXCAVATION AND CONSTRUCTION OF PIPES AND STRUCTURES, TRENCHES MUST BE ADEQUATELY BRACED AND PROTECTED AGAINST
- 9. ALL CEMENT LINED DUCTILE IRON PIPE TO BE INSTALLED WITH POLY WRAP PER SPECIFICATIONS.
- 10. ALL FITTINGS TO BE WAX TAPED PER SPECIFICATIONS.
- 11. ALL HARDWARE ON OCEAN & RAYMOND STREET TO BE SS304.
- 12. PROPOSED WATER MAIN TO BE INSTALLED WITHOUT USE OF TEMPORARY BYPASS PIPING. ONE 8-HOUR SHUTDOWN WILL BE PERMITTED FOR EACH CONNECTION TO EXISTING WATER MAIN.
- 13. SILT SOCKS TO BE INSTALLED IN 200' LENGTHS ALONG OCEAN STREET WITHIN THE CURRENT WORK ZONE. CONTRACTOR SHALL REMOVE AND RELOCATE/REPLACE SILT SOCKS AS REQUIRED DURING CONSTRUCTION.
- 14. EXISTING WATER MAINS SHALL BE ABANDONED BY CUTTING AND CAPPING, UPON TESTING & ACCEPTANCE OF NEW WATER MAINS.





BOBREK


141 PINE STREET DANVERS, MA 01923 WWW.gobobrek.COM

MANCHESTER DPW 10 CENTRAL STREET MANCHESTER BY THE SEA, MA 01944

2019 WATER MAIN IMPROVEMENTS

PROJECT INFO

REV DESCRIPTION



OCEAN ST. WATER MAIN

SHEET NAME:

40 FEET

SCALE = 1":20'

DR BY: BTP CHK BY: JPB PROJ NO: 18-014

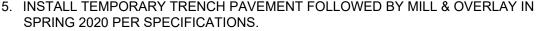
DATE: JULY 2019


- 1. BASE MAPPING OF THE PROJECT SITE HAS BEEN TAKEN FROM THE MANCHESTER BY THE SEA, GIS SYSTEM.
- CONTRACTOR IS TO NOTIFY ENGINEER IMMEDIATELY OF ANY DISCREPANCIES PRIOR TO PROCEEDING WITH PROPOSED WORK.
- THIS PLAN DOES NOT NECESSARILY DEPICT THE EXACT LOCATION AND SIZE OF ALL UTILITIES WHICH MAY EXIST AT THIS TIME INSIDE OR OUTSIDE OF EXISTING OR PROPOSED BUILDINGS, ON THE SUBJECT PROPERTY, WITHIN THE STREET RIGHT-OF-WAY, OR ON ABUTTING LOTS.
- 4. THE ADJACENT ABUTTER(S) MUST BE NOTIFIED TWO WEEKS PRIOR TO MOBILIZATION ON A STREET AND 48 HOURS PRIOR TO A SCHEDULED
- 5. CUTTING AND CAPPING FOR SAID UTILITIES AND REMOVAL/ABANDONMENT/CAPPING BEYOND THE PROPERTY LINE SHALL BE AS PER INSTRUCTED BY THE RESPECTIVE UTILITY COMPANY.
- 6. THE CONTRACTOR IS RESPONSIBLE FOR VERIFYING AND RECORDING THE EXACT LOCATION OF EACH PROPOSED UTILITY CONNECTION.
- 7. CONTACT THE TOWN OF MANCHESTER BY THE SEA FOR THE MARKING OF MANCHESTER MUNICIPAL UTILITIES, CONTACT DIG-SAFE AT 1-888-344-7233 OR 1-800-322-4844 AT LEAST 72 HOURS PRIOR TO EXCAVATION.
- 8. DURING EXCAVATION AND CONSTRUCTION OF PIPES AND STRUCTURES, TRENCHES MUST BE ADEQUATELY BRACED AND PROTECTED AGAINST
- 9. ALL CEMENT LINED DUCTILE IRON PIPE TO BE INSTALLED WITH POLY WRAP PER SPECIFICATIONS.
- 10. ALL FITTINGS TO BE WAX TAPED PER SPECIFICATIONS.

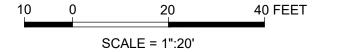
RESOURCE AREA LEGEND

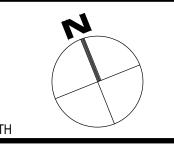
COASTAL BANK

- 11. ALL HARDWARE ON OCEAN & RAYMOND STREET TO BE SS304.
- 12. PROPOSED WATER MAIN TO BE INSTALLED WITHOUT USE OF TEMPORARY BYPASS PIPING. ONE 8-HOUR SHUTDOWN WILL BE PERMITTED FOR EACH CONNECTION TO EXISTING WATER MAIN.
- THE CURRENT WORK ZONE. CONTRACTOR SHALL REMOVE AND RELOCATE/REPLACE SILT SOCKS AS REQUIRED DURING CONSTRUCTION.
- 14. EXISTING WATER MAINS SHALL BE ABANDONED BY CUTTING AND CAPPING, UPON TESTING & ACCEPTANCE OF NEW WATER MAINS.
- 15. INSTALL TEMPORARY TRENCH PAVEMENT FOLLOWED BY MILL & OVERLAY IN










BOBREK

141 PINE STREET DANVERS, MA 01923 WWW.gobobrek.COM

MANCHESTER DPW 10 CENTRAL STREET MANCHESTER BY THE SEA, MA 01944

2019 WATER MAIN IMPROVEMENTS PROJECT INFO

REV DESCRIPTION



OCEAN ST. WATER MAIN

DR BY: BTP CHK BY: JPB

SCALE: 1"=20'

PROJ NO: 18-014 DATE: JULY 2019

- 1. BASE MAPPING OF THE PROJECT SITE HAS BEEN TAKEN FROM THE MANCHESTER BY THE SEA, GIS SYSTEM.
- 2. CONTRACTOR IS TO NOTIFY ENGINEER IMMEDIATELY OF ANY DISCREPANCIES PRIOR TO PROCEEDING WITH PROPOSED WORK.
- 3. THIS PLAN DOES NOT NECESSARILY DEPICT THE EXACT LOCATION AND SIZE OF ALL UTILITIES WHICH MAY EXIST AT THIS TIME INSIDE OR OUTSIDE OF EXISTING OR PROPOSED BUILDINGS, ON THE SUBJECT PROPERTY, WITHIN THE STREET RIGHT-OF-WAY, OR ON ABUTTING LOTS.
- 4. THE ADJACENT ABUTTER(S) MUST BE NOTIFIED TWO WEEKS PRIOR TO MOBILIZATION ON A STREET AND 48 HOURS PRIOR TO A SCHEDULED
- 5. CUTTING AND CAPPING FOR SAID UTILITIES AND REMOVAL/ABANDONMENT/CAPPING BEYOND THE PROPERTY LINE SHALL BE AS PER INSTRUCTED BY THE RESPECTIVE UTILITY COMPANY.
- 6. THE CONTRACTOR IS RESPONSIBLE FOR VERIFYING AND RECORDING THE EXACT LOCATION OF EACH PROPOSED UTILITY CONNECTION.
- 7. CONTACT THE TOWN OF MANCHESTER BY THE SEA FOR THE MARKING OF MANCHESTER MUNICIPAL UTILITIES, CONTACT DIG-SAFE AT 1-888-344-7233 OR 1-800-322-4844 AT LEAST 72 HOURS PRIOR TO EXCAVATION.
- 8. DURING EXCAVATION AND CONSTRUCTION OF PIPES AND STRUCTURES, TRENCHES MUST BE ADEQUATELY BRACED AND PROTECTED AGAINST
- 9. ALL CEMENT LINED DUCTILE IRON PIPE TO BE INSTALLED WITH POLY WRAP PER SPECIFICATIONS.
- 10. ALL FITTINGS TO BE WAX TAPED PER SPECIFICATIONS.
- 11. ALL HARDWARE ON OCEAN & RAYMOND STREET TO BE SS304.
- 12. PROPOSED WATER MAIN TO BE INSTALLED WITHOUT USE OF TEMPORARY BYPASS PIPING. ONE 8-HOUR SHUTDOWN WILL BE PERMITTED FOR EACH CONNECTION TO EXISTING WATER MAIN.
- 13. SILT SOCKS TO BE INSTALLED IN 200' LENGTHS ALONG OCEAN STREET WITHIN THE CURRENT WORK ZONE. CONTRACTOR SHALL REMOVE AND RELOCATE/REPLACE SILT SOCKS AS REQUIRED DURING CONSTRUCTION.
- 14. EXISTING WATER MAINS SHALL BE ABANDONED BY CUTTING AND CAPPING, UPON TESTING & ACCEPTANCE OF NEW WATER MAINS.

RESOURCE AREA LEGEND

COASTAL BANK

OUNT COASTAL BANK NO DISTURB

OUNT COASTAL BANK NO BUILD

100' COASTAL BANK BUFFER

BORDERING VEGETATED WETLAND

30' BVW NO DISTURB ZONE

50' BVW NO BUILD ZONE

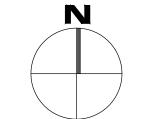
100' BVW BUFFER ZONE

RIVER BANK

100' RIVERFRONT AREA

RESOURCE AREA SEPARATOR

FEMA 100-YEAR FLOOD



NORTH

BOBREK

141 PINE STREET DANVERS, MA 01923 WWW.gobobrek.COM

MANCHESTER DPW 10 CENTRAL STREET MANCHESTER BY THE SEA, MA 01944

JENT

2019 WATER MAIN IMPROVEMENTS

PROJECT INFO

REV DESCRIPTION DATE OF MASSA DE LA CIVIL NO. 49990

STAMP:

OCEAN ST. WATER MAIN

SHEET NAME:

40 FEET

SCALE = 1":20'

C-103

SHT NO:
DR BY: BTP
CHK BY: JPB
PROJ NO: 18-014
DATE: JULY 2019
SCALE: 1"=20'



- 1. BASE MAPPING OF THE PROJECT SITE HAS BEEN TAKEN FROM THE MANCHESTER BY THE SEA, GIS SYSTEM.
- 2. CONTRACTOR IS TO NOTIFY ENGINEER IMMEDIATELY OF ANY DISCREPANCIES PRIOR TO PROCEEDING WITH PROPOSED WORK.
- 3. THIS PLAN DOES NOT NECESSARILY DEPICT THE EXACT LOCATION AND SIZE OF ALL UTILITIES WHICH MAY EXIST AT THIS TIME INSIDE OR OUTSIDE OF EXISTING OR PROPOSED BUILDINGS, ON THE SUBJECT PROPERTY, WITHIN
- 4. THE ADJACENT ABUTTER(S) MUST BE NOTIFIED TWO WEEKS PRIOR TO MOBILIZATION ON A STREET AND 48 HOURS PRIOR TO A SCHEDULED SHUTDOWN

THE STREET RIGHT-OF-WAY, OR ON ABUTTING LOTS.

- 5. CUTTING AND CAPPING FOR SAID UTILITIES AND REMOVAL/ABANDONMENT/CAPPING BEYOND THE PROPERTY LINE SHALL BE AS PER INSTRUCTED BY THE RESPECTIVE UTILITY COMPANY.
- 6. THE CONTRACTOR IS RESPONSIBLE FOR VERIFYING AND RECORDING THE EXACT LOCATION OF EACH PROPOSED UTILITY CONNECTION.
- 7. CONTACT THE TOWN OF MANCHESTER BY THE SEA FOR THE MARKING OF MANCHESTER MUNICIPAL UTILITIES, CONTACT DIG-SAFE AT 1-888-344-7233 OR 1-800-322-4844 AT LEAST 72 HOURS PRIOR TO EXCAVATION.
- 8. DURING EXCAVATION AND CONSTRUCTION OF PIPES AND STRUCTURES, TRENCHES MUST BE ADEQUATELY BRACED AND PROTECTED AGAINST
- 9. ALL CEMENT LINED DUCTILE IRON PIPE TO BE INSTALLED WITH POLY WRAP PER SPECIFICATIONS.
- 10. ALL FITTINGS TO BE WAX TAPED PER SPECIFICATIONS.
- 11. ALL HARDWARE ON OCEAN & RAYMOND STREET TO BE SS304.
- 12. PROPOSED WATER MAIN TO BE INSTALLED WITHOUT USE OF TEMPORARY BYPASS PIPING. ONE 8-HOUR SHUTDOWN WILL BE PERMITTED FOR EACH CONNECTION TO EXISTING WATER MAIN.
- 13. SILT SOCKS TO BE INSTALLED IN 200' LENGTHS ALONG OCEAN STREET WITHIN THE CURRENT WORK ZONE. CONTRACTOR SHALL REMOVE AND RELOCATE/REPLACE SILT SOCKS AS REQUIRED DURING CONSTRUCTION.
- 14. EXISTING WATER MAINS SHALL BE ABANDONED BY CUTTING AND CAPPING, UPON TESTING & ACCEPTANCE OF NEW WATER MAINS.

RESOURCE AREA LEGEND

COASTAL BANK

30' COASTAL BANK NO DISTURB

50' COASTAL BANK NO BUILD

100' COASTAL BANK BUFFER

BORDERING VEGETATED WETLAND

30' BVW NO DISTURB ZONE

50' BVW NO BUILD ZONE

100' BVW BUFFER ZONE

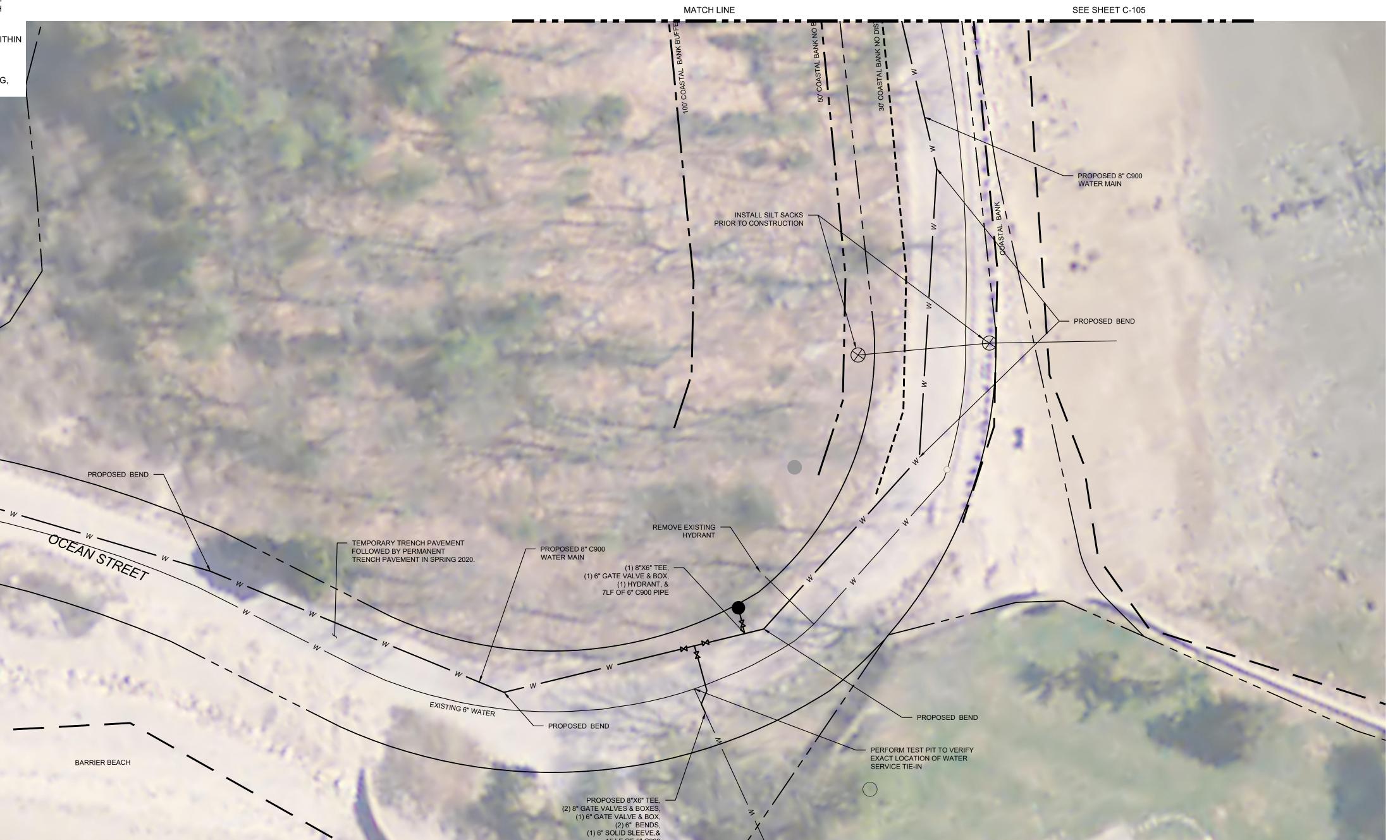
RIVER BANK

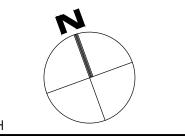
100' RIVERFRONT AREA

200' RIVERFRONT AREA

RESOURCE AREA SEPARATOR

FEMA 100-YEAR FLOOD





BOBREK

141 PINE STREET DANVERS, MA 01923 WWW.gobobrek.COM

MANCHESTER DPW 10 CENTRAL STREET MANCHESTER BY THE SEA, MA 01944

IENT

2019 WATER MAIN IMPROVEMENTS

REV DESCRIPTION DATE

.....

OCEAN ST. WATER MAIN

HEET NAME:

C-104

SHT NO:

DR BY: BTP

CHK BY: JPB

PROJ NO: 18-014

DATE: JULY 2019

SCALE: 1"=20'

40 FEET

SCALE = 1":20'

- 1. BASE MAPPING OF THE PROJECT SITE HAS BEEN TAKEN FROM THE MANCHESTER BY THE SEA, GIS SYSTEM.
- 2. CONTRACTOR IS TO NOTIFY ENGINEER IMMEDIATELY OF ANY DISCREPANCIES PRIOR TO PROCEEDING WITH PROPOSED WORK.

EXISTING OR PROPOSED BUILDINGS, ON THE SUBJECT PROPERTY, WITHIN THE STREET RIGHT-OF-WAY, OR ON ABUTTING LOTS.

- PRIOR TO PROCEEDING WITH PROPOSED WORK.3. THIS PLAN DOES NOT NECESSARILY DEPICT THE EXACT LOCATION AND SIZE OF ALL UTILITIES WHICH MAY EXIST AT THIS TIME INSIDE OR OUTSIDE OF
- 4. THE ADJACENT ABUTTER(S) MUST BE NOTIFIED PRIOR TO THE START OF CONSTRUCTION.
- 5. CUTTING AND CAPPING FOR SAID UTILITIES AND REMOVAL/ABANDONMENT/CAPPING BEYOND THE PROPERTY LINE SHALL BE AS PER INSTRUCTED BY THE RESPECTIVE UTILITY COMPANY.
- 6. THE CONTRACTOR IS RESPONSIBLE FOR VERIFYING AND RECORDING THE EXACT LOCATION OF EACH PROPOSED UTILITY CONNECTION.
- 7. CONTACT THE TOWN OF MANCHESTER BY THE SEA FOR THE MARKING OF MANCHESTER MUNICIPAL UTILITIES, CONTACT DIG-SAFE AT 1-888-344-7233 OR 1-800-322-4844 AT LEAST 72 HOURS PRIOR TO EXCAVATION.
- 8. DURING EXCAVATION AND CONSTRUCTION OF PIPES AND STRUCTURES, TRENCHES MUST BE ADEQUATELY BRACED AND PROTECTED AGAINST
- 9. ALL CEMENT LINED DUCTILE IRON PIPE TO BE INSTALLED WITH POLY WRAP PER SPECIFICATIONS.
- 10. ALL FITTINGS TO BE WAX TAPED PER SPECIFICATIONS.
- 11. ALL HARDWARE ON OCEAN & RAYMOND STREET TO BE SS304.
- 12. PROPOSED WATER MAIN TO BE INSTALLED WITHOUT USE OF TEMPORARY BYPASS PIPING. ONE 8-HOUR SHUTDOWN WILL BE PERMITTED FOR EACH CONNECTION TO EXISTING WATER MAIN.
- 13. SILT SOCKS TO BE INSTALLED IN 200' LENGTHS ALONG OCEAN STREET WITHIN THE CURRENT WORK ZONE. CONTRACTOR SHALL REMOVE AND RELOCATE/REPLACE SILT SOCKS AS REQUIRED DURING CONSTRUCTION.
- 14. EXISTING WATER MAINS SHALL BE ABANDONED BY CUTTING AND CAPPING, UPON TESTING & ACCEPTANCE OF NEW WATER MAINS.

RESOURCE AREA LEGEND

 COASTAL BANK
 30' COASTAL BANK NO DISTURB
 50' COASTAL BANK NO BUILD
 100' COASTAL BANK BUFFER
 BORDERING VEGETATED WETLAND
 30' BVW NO DISTURB ZONE
 50' BVW NO BUILD ZONE
 100' BVW BUFFER ZONE
 RIVER BANK
 100' RIVERFRONT AREA
 200' RIVERFRONT AREA
 RESOURCE AREA SEPARATOR
 FEMA 100-YEAR FLOOD





BOBREK

141 PINE STREET DANVERS, MA 01923 WWW.gobobrek.COM

MANCHESTER DPW 10 CENTRAL STREET MANCHESTER BY THE SEA, MA 01944

IENT

2019 WATER MAIN IMPROVEMENTS

PROJECT INFO

REV DESCRIPTION DAT

-

OCEAN ST. WATER MAIN

SHEET NAME:

C-105

SHT NO:

DR BY: BTP

CHK BY: JPB

PROJ NO: 18-014

DATE: JULY 2019

SCALE: 1"=20'

10 0 20 40 FEET

SCALE = 1":20'

- 1. BASE MAPPING OF THE PROJECT SITE HAS BEEN TAKEN FROM THE MANCHESTER BY THE SEA, GIS SYSTEM.
- CONTRACTOR IS TO NOTIFY ENGINEER IMMEDIATELY OF ANY DISCREPANCIES PRIOR TO PROCEEDING WITH PROPOSED WORK.
- THIS PLAN DOES NOT NECESSARILY DEPICT THE EXACT LOCATION AND SIZE OF ALL UTILITIES WHICH MAY EXIST AT THIS TIME INSIDE OR OUTSIDE OF EXISTING OR PROPOSED BUILDINGS, ON THE SUBJECT PROPERTY, WITHIN THE STREET RIGHT-OF-WAY, OR ON ABUTTING LOTS.
- 4. THE ADJACENT ABUTTER(S) MUST BE NOTIFIED TWO WEEKS PRIOR TO MOBILIZATION ON A STREET AND 48 HOURS PRIOR TO A SCHEDULED
- 5. CUTTING AND CAPPING FOR SAID UTILITIES AND REMOVAL/ABANDONMENT/CAPPING BEYOND THE PROPERTY LINE SHALL BE AS PER INSTRUCTED BY THE RESPECTIVE UTILITY COMPANY.
- 6. THE CONTRACTOR IS RESPONSIBLE FOR VERIFYING AND RECORDING THE EXACT LOCATION OF EACH PROPOSED UTILITY CONNECTION.
- 7. CONTACT THE TOWN OF MANCHESTER BY THE SEA FOR THE MARKING OF MANCHESTER MUNICIPAL UTILITIES, CONTACT DIG-SAFE AT 1-888-344-7233 OR 1-800-322-4844 AT LEAST 72 HOURS PRIOR TO EXCAVATION.
- 8. DURING EXCAVATION AND CONSTRUCTION OF PIPES AND STRUCTURES, TRENCHES MUST BE ADEQUATELY BRACED AND PROTECTED AGAINST
- 9. ALL CEMENT LINED DUCTILE IRON PIPE TO BE INSTALLED WITH POLY WRAP PER SPECIFICATIONS.
- 10. ALL FITTINGS OUTSIDE OF C900 LIMITS TO BE WAX TAPED PER SPECIFICATIONS.
- 11. ALL HARDWARE ON OCEAN & RAYMOND STREET TO BE SS304.

RESOURCE AREA LEGEND

COASTAL BANK

30' COASTAL BANK NO DISTURB 50' COASTAL BANK NO BUILD 100' COASTAL BANK BUFFER

BORDERING VEGETATED WETLAND

30' BVW NO DISTURB ZONE 50' BVW NO BUILD ZONE 100' BVW BUFFER ZONE

100' RIVERFRONT AREA

200' RIVERFRONT AREA

FEMA 100-YEAR FLOOD

RESOURCE AREA SEPARATOR

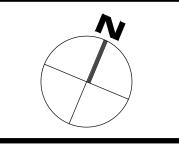
- 12. PROPOSED WATER MAIN TO BE INSTALLED WITHOUT USE OF TEMPORARY BYPASS PIPING. ONE 8-HOUR SHUTDOWN WILL BE PERMITTED FOR EACH CONNECTION TO EXISTING WATER MAIN.
- THE CURRENT WORK ZONE. CONTRACTOR SHALL REMOVE AND RELOCATE/REPLACE SILT SOCKS AS REQUIRED DURING CONSTRUCTION.
- 14. EXISTING WATER MAINS SHALL BE ABANDONED BY CUTTING AND CAPPING, UPON TESTING & ACCEPTANCE OF NEW WATER MAINS.





SCALE = 1":20'

PROPOSED BEND



BOBREK

141 PINE STREET DANVERS, MA 01923 WWW.gobobrek.COM

MANCHESTER DPW 10 CENTRAL STREET MANCHESTER BY THE SEA, MA 01944

2019 WATER MAIN IMPROVEMENTS

PROJECT INFO

REV DESCRIPTION

BOBREK CIVIL

MAGNOLIA **AVENUE** WATER MAIN

SHEET NAME:

DR BY: BTP CHK BY: JPB

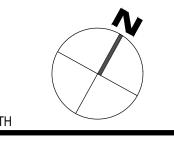
PROJ NO: 18-014 DATE: JUNE 2019 SCALE: 1"=20'

- 1. BASE MAPPING OF THE PROJECT SITE HAS BEEN TAKEN FROM THE MANCHESTER BY THE SEA, GIS SYSTEM.
- 2. CONTRACTOR IS TO NOTIFY ENGINEER IMMEDIATELY OF ANY DISCREPANCIES PRIOR TO PROCEEDING WITH PROPOSED WORK.
- 3. THIS PLAN DOES NOT NECESSARILY DEPICT THE EXACT LOCATION AND SIZE OF ALL UTILITIES WHICH MAY EXIST AT THIS TIME INSIDE OR OUTSIDE OF EXISTING OR PROPOSED BUILDINGS, ON THE SUBJECT PROPERTY, WITHIN THE STREET RIGHT-OF-WAY, OR ON ABUTTING LOTS.
- 4. THE ADJACENT ABUTTER(S) MUST BE NOTIFIED TWO WEEKS PRIOR TO MOBILIZATION ON A STREET AND 48 HOURS PRIOR TO A SCHEDULED
- 5. CUTTING AND CAPPING FOR SAID UTILITIES AND REMOVAL/ABANDONMENT/CAPPING BEYOND THE PROPERTY LINE SHALL BE AS PER INSTRUCTED BY THE RESPECTIVE UTILITY COMPANY.
- 6. THE CONTRACTOR IS RESPONSIBLE FOR VERIFYING AND RECORDING THE EXACT LOCATION OF EACH PROPOSED UTILITY CONNECTION.
- 7. CONTACT THE TOWN OF MANCHESTER BY THE SEA FOR THE MARKING OF MANCHESTER MUNICIPAL UTILITIES, CONTACT DIG-SAFE AT 1-888-344-7233 OR 1-800-322-4844 AT LEAST 72 HOURS PRIOR TO EXCAVATION.
- 8. DURING EXCAVATION AND CONSTRUCTION OF PIPES AND STRUCTURES, TRENCHES MUST BE ADEQUATELY BRACED AND PROTECTED AGAINST
- 9. ALL CEMENT LINED DUCTILE IRON PIPE TO BE INSTALLED WITH POLY WRAP PER SPECIFICATIONS.
- 10. ALL FITTINGS OUTSIDE OF C900 LIMITS TO BE WAX TAPED PER SPECIFICATIONS.
- 11. ALL HARDWARE ON OCEAN & RAYMOND STREET TO BE SS304.
- 12. PROPOSED WATER MAIN TO BE INSTALLED WITHOUT USE OF TEMPORARY BYPASS PIPING. ONE 8-HOUR SHUTDOWN WILL BE PERMITTED FOR EACH CONNECTION TO EXISTING WATER MAIN.
- 13. SILT SOCKS TO BE INSTALLED IN 200' LENGTHS ALONG OCEAN STREET WITHIN THE CURRENT WORK ZONE. CONTRACTOR SHALL REMOVE AND RELOCATE/REPLACE SILT SOCKS AS REQUIRED DURING CONSTRUCTION.
- 14. EXISTING WATER MAINS SHALL BE ABANDONED BY CUTTING AND CAPPING, UPON TESTING & ACCEPTANCE OF NEW WATER MAINS.

RESOURCE AREA LEGEND

	COASTAL BANK
	30' COASTAL BANK NO DISTURB
	50' COASTAL BANK NO BUILD
	100' COASTAL BANK BUFFER
	BORDERING VEGETATED WETLAND
	30' BVW NO DISTURB ZONE
	50' BVW NO BUILD ZONE
1 1	100' BVW BUFFER ZONE
	RIVER BANK
	100' RIVERFRONT AREA
	200' RIVERFRONT AREA
	RESOURCE AREA SEPARATOR
	FEMA 100-YEAR FLOOD





BOBREK

141 PINE STREET DANVERS, MA 01923 WWW.gobobrek.COM


MANCHESTER DPW 10 CENTRAL STREET MANCHESTER BY THE SEA, MA 01944

JENT

2019 WATER MAIN IMPROVEMENTS

PROJECT INFO

REV DESCRIPTION DA



MAGNOLIA AVENUE WATER MAIN

HEET NAME:

40 FEET

SCALE = 1":20'

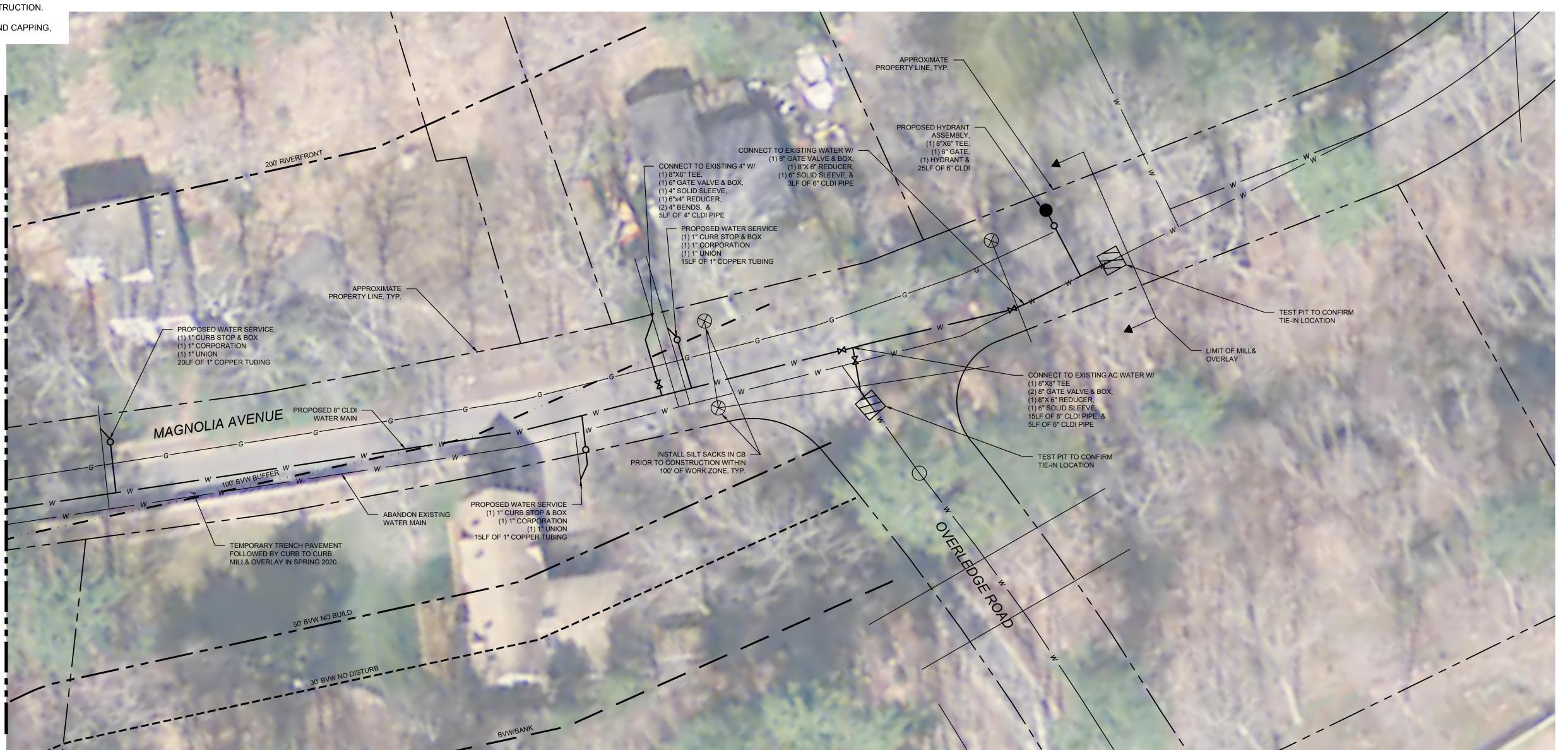
C-201

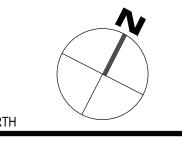
SHT NO:
DR BY:BTP
CHK BY: JPB
PROJ NO: 18-014
DATE: JULY 2019

- 1. BASE MAPPING OF THE PROJECT SITE HAS BEEN TAKEN FROM THE MANCHESTER BY THE SEA, GIS SYSTEM.
- 2. CONTRACTOR IS TO NOTIFY ENGINEER IMMEDIATELY OF ANY DISCREPANCIES PRIOR TO PROCEEDING WITH PROPOSED WORK.
- THIS PLAN DOES NOT NECESSARILY DEPICT THE EXACT LOCATION AND SIZE OF ALL UTILITIES WHICH MAY EXIST AT THIS TIME INSIDE OR OUTSIDE OF EXISTING OR PROPOSED BUILDINGS, ON THE SUBJECT PROPERTY, WITHIN THE STREET RIGHT-OF-WAY, OR ON ABUTTING LOTS.
- 4. THE ADJACENT ABUTTER(S) MUST BE NOTIFIED TWO WEEKS PRIOR TO MOBILIZATION ON A STREET AND 48 HOURS PRIOR TO A SCHEDULED SHUTDOWN
- 5. CUTTING AND CAPPING FOR SAID UTILITIES AND REMOVAL/ABANDONMENT/CAPPING BEYOND THE PROPERTY LINE SHALL BE AS PER INSTRUCTED BY THE RESPECTIVE UTILITY COMPANY.
- 6. THE CONTRACTOR IS RESPONSIBLE FOR VERIFYING AND RECORDING THE EXACT LOCATION OF EACH PROPOSED UTILITY CONNECTION.
- 7. CONTACT THE TOWN OF MANCHESTER BY THE SEA FOR THE MARKING OF MANCHESTER MUNICIPAL UTILITIES, CONTACT DIG-SAFE AT 1-888-344-7233 OR 1-800-322-4844 AT LEAST 72 HOURS PRIOR TO EXCAVATION.
- 8. DURING EXCAVATION AND CONSTRUCTION OF PIPES AND STRUCTURES, TRENCHES MUST BE ADEQUATELY BRACED AND PROTECTED AGAINST
- 9. ALL CEMENT LINED DUCTILE IRON PIPE TO BE INSTALLED WITH POLY WRAP PER SPECIFICATIONS.
- 10. ALL FITTINGS OUTSIDE OF C900 LIMITS TO BE WAX TAPED PER SPECIFICATIONS.
- 11. ALL HARDWARE ON OCEAN & RAYMOND STREET TO BE SS304.
- 12. PROPOSED WATER MAIN TO BE INSTALLED WITHOUT USE OF TEMPORARY BYPASS PIPING. ONE 8-HOUR SHUTDOWN WILL BE PERMITTED FOR EACH CONNECTION TO EXISTING WATER MAIN.
- 13. SILT SOCKS TO BE INSTALLED IN 200' LENGTHS ALONG OCEAN STREET WITHIN THE CURRENT WORK ZONE. CONTRACTOR SHALL REMOVE AND RELOCATE/REPLACE SILT SOCKS AS REQUIRED DURING CONSTRUCTION.
- 14. EXISTING WATER MAINS SHALL BE ABANDONED BY CUTTING AND CAPPING, UPON TESTING & ACCEPTANCE OF NEW WATER MAINS.

RESOURCE AREA LEGEND

	COASTAL BANK
	30' COASTAL BANK NO DISTURB
	50' COASTAL BANK NO BUILD
	100' COASTAL BANK BUFFER
	BORDERING VEGETATED WETLAND
	30' BVW NO DISTURB ZONE
	50' BVW NO BUILD ZONE
	100' BVW BUFFER ZONE
	RIVER BANK
	100' RIVERFRONT AREA
	200' RIVERFRONT AREA
— — —	RESOURCE AREA SEPARATOR
	FEMA 100-YEAR FLOOD





BOBREK


141 PINE STREET DANVERS, MA 01923 WWW.gobobrek.COM

MANCHESTER DPW 10 CENTRAL STREET MANCHESTER BY THE SEA, MA 01944

NT

2019 WATER MAIN IMPROVEMENTS

REV DESCRIPTION DATE



MAGNOLIA AVENUE WATER MAIN

SHEET NAME

40 FEET

SCALE = 1":20'

C-202

SHT NO:
DR BY:BTP
CHK BY: JPB
PROJ NO: 18-014

DATE: JULY 2019

- . BASE MAPPING OF THE PROJECT SITE HAS BEEN TAKEN FROM THE MANCHESTER BY THE SEA, GIS SYSTEM.
- CONTRACTOR IS TO NOTIFY ENGINEER IMMEDIATELY OF ANY DISCREPANCIES PRIOR TO PROCEEDING WITH PROPOSED WORK.
- 3. THIS PLAN DOES NOT NECESSARILY DEPICT THE EXACT LOCATION AND SIZE OF ALL UTILITIES WHICH MAY EXIST AT THIS TIME INSIDE OR OUTSIDE OF EXISTING OR PROPOSED BUILDINGS, ON THE SUBJECT PROPERTY, WITHIN THE STREET RIGHT-OF-WAY, OR ON ABUTTING LOTS.
- 4. THE ADJACENT ABUTTER(S) MUST BE NOTIFIED TWO WEEKS PRIOR TO MOBILIZATION ON A STREET AND 48 HOURS PRIOR TO A SCHEDULED
- 5. CUTTING AND CAPPING FOR SAID UTILITIES AND REMOVAL/ABANDONMENT/CAPPING BEYOND THE PROPERTY LINE SHALL BE AS PER INSTRUCTED BY THE RESPECTIVE UTILITY COMPANY.
- 6. THE CONTRACTOR IS RESPONSIBLE FOR VERIFYING AND RECORDING THE EXACT LOCATION OF EACH PROPOSED UTILITY CONNECTION.
- 7. CONTACT THE TOWN OF MANCHESTER BY THE SEA FOR THE MARKING OF MANCHESTER MUNICIPAL UTILITIES, CONTACT DIG-SAFE AT 1-888-344-7233 OR 1-800-322-4844 AT LEAST 72 HOURS PRIOR TO EXCAVATION.
- 8. DURING EXCAVATION AND CONSTRUCTION OF PIPES AND STRUCTURES, TRENCHES MUST BE ADEQUATELY BRACED AND PROTECTED AGAINST
- 9. ALL CEMENT LINED DUCTILE IRON PIPE TO BE INSTALLED WITH POLY WRAP PER SPECIFICATIONS.
- 10. ALL FITTINGS TO BE WAX TAPED PER SPECIFICATIONS.

RESOURCE AREA LEGEND

50' COASTAL BANK NO BUILD 100' COASTAL BANK BUFFER

30' BVW NO DISTURB ZONE 50' BVW NO BUILD ZONE 100' BVW BUFFER ZONE

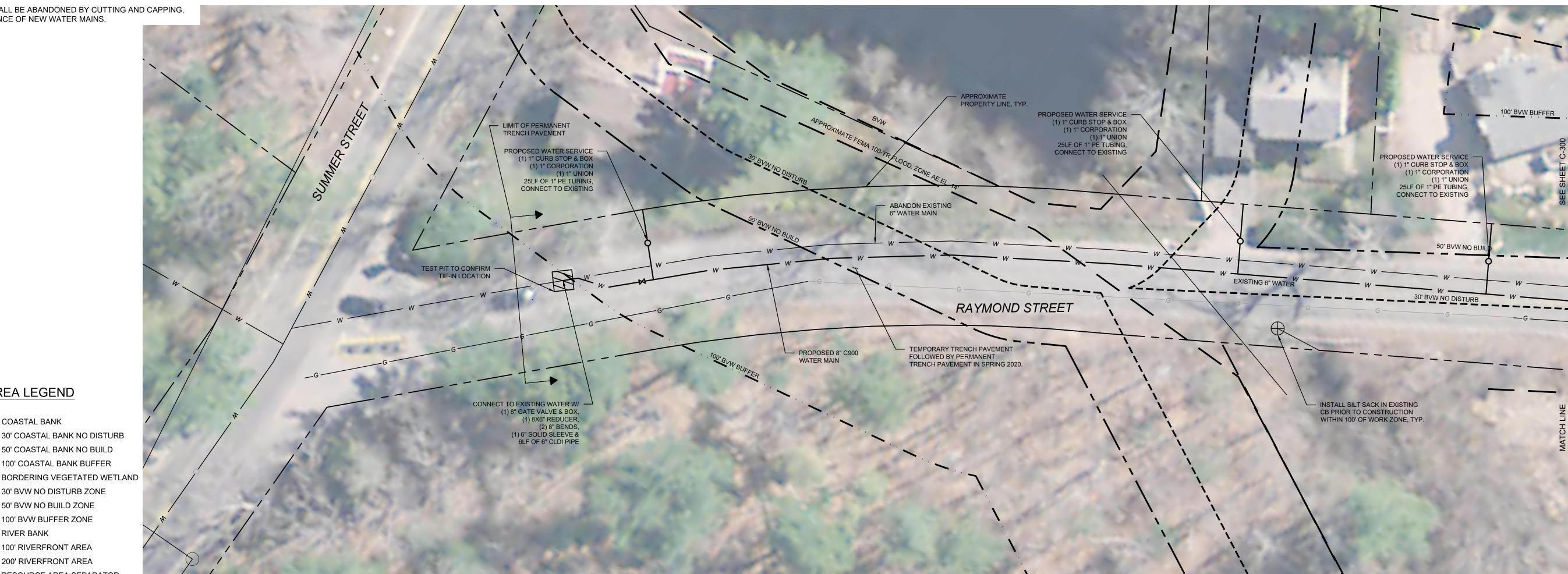
100' RIVERFRONT AREA

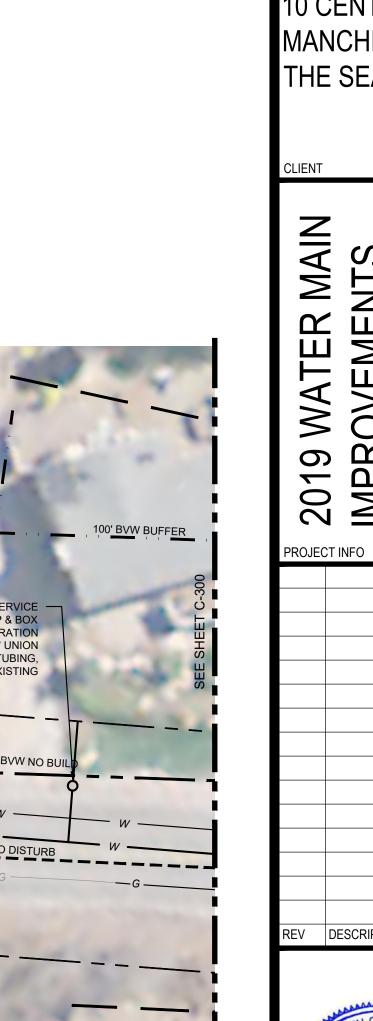
200' RIVERFRONT AREA

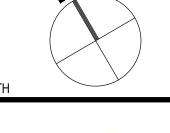
FEMA 100-YEAR FLOOD

RESOURCE AREA SEPARATOR

- 11. ALL HARDWARE ON OCEAN & RAYMOND STREET TO BE SS304.
- 12. PROPOSED WATER MAIN TO BE INSTALLED WITHOUT USE OF TEMPORARY BYPASS PIPING. ONE 8-HOUR SHUTDOWN WILL BE PERMITTED FOR EACH CONNECTION TO EXISTING WATER MAIN.
- 13. SILT SOCKS TO BE INSTALLED IN 200' LENGTHS ALONG OCEAN STREET WITHIN THE CURRENT WORK ZONE. CONTRACTOR SHALL REMOVE AND RELOCATE/REPLACE SILT SOCKS AS REQUIRED DURING CONSTRUCTION.
- 14. EXISTING WATER MAINS SHALL BE ABANDONED BY CUTTING AND CAPPING, UPON TESTING & ACCEPTANCE OF NEW WATER MAINS.







BOBREK

141 PINE STREET DANVERS, MA 01923 WWW.gobobrek.COM

MANCHESTER DPW 10 CENTRAL STREET MANCHESTER BY THE SEA, MA 01944

2019 WATER MAIN IMPROVEMENTS

REV DESCRIPTION



RAYMOND STREET WATER MAIN

DR BY: BTP CHK BY: JPB PROJ NO: 18-014

DATE: JULY 2019

SCALE: 1"=20'

40 FEET SCALE = 1":20'

- BASE MAPPING OF THE PROJECT SITE HAS BEEN TAKEN FROM THE MANCHESTER BY THE SEA, GIS SYSTEM.
- 2. CONTRACTOR IS TO NOTIFY ENGINEER IMMEDIATELY OF ANY DISCREPANCIES PRIOR TO PROCEEDING WITH PROPOSED WORK.
- 3. THIS PLAN DOES NOT NECESSARILY DEPICT THE EXACT LOCATION AND SIZE OF ALL UTILITIES WHICH MAY EXIST AT THIS TIME INSIDE OR OUTSIDE OF EXISTING OR PROPOSED BUILDINGS, ON THE SUBJECT PROPERTY, WITHIN THE STREET RIGHT-OF-WAY, OR ON ABUTTING LOTS.
- 4. THE ADJACENT ABUTTER(S) MUST BE NOTIFIED TWO WEEKS PRIOR TO MOBILIZATION ON A STREET AND 48 HOURS PRIOR TO A SCHEDULED
- 5. CUTTING AND CAPPING FOR SAID UTILITIES AND REMOVAL/ABANDONMENT/CAPPING BEYOND THE PROPERTY LINE SHALL BE AS PER INSTRUCTED BY THE RESPECTIVE UTILITY COMPANY.
- 6. THE CONTRACTOR IS RESPONSIBLE FOR VERIFYING AND RECORDING THE EXACT LOCATION OF EACH PROPOSED UTILITY CONNECTION.
- 7. CONTACT THE TOWN OF MANCHESTER BY THE SEA FOR THE MARKING OF MANCHESTER MUNICIPAL UTILITIES, CONTACT DIG-SAFE AT 1-888-344-7233 OR 1-800-322-4844 AT LEAST 72 HOURS PRIOR TO EXCAVATION.
- 8. DURING EXCAVATION AND CONSTRUCTION OF PIPES AND STRUCTURES, TRENCHES MUST BE ADEQUATELY BRACED AND PROTECTED AGAINST
- 9. ALL CEMENT LINED DUCTILE IRON PIPE TO BE INSTALLED WITH POLY WRAP PER SPECIFICATIONS.
- 10. ALL FITTINGS TO BE WAX TAPED PER SPECIFICATIONS.
- 11. ALL HARDWARE ON OCEAN & RAYMOND STREET TO BE \$\$304.
- 12. PROPOSED WATER MAIN TO BE INSTALLED WITHOUT USE OF TEMPORARY BYPASS PIPING. ONE 8-HOUR SHUTDOWN WILL BE PERMITTED FOR EACH CONNECTION TO EXISTING WATER MAIN.
- 13. SILT SOCKS TO BE INSTALLED IN 200' LENGTHS ALONG OCEAN STREET WITHIN THE CURRENT WORK ZONE. CONTRACTOR SHALL REMOVE AND RELOCATE/REPLACE SILT SOCKS AS REQUIRED DURING CONSTRUCTION.
- 14. EXISTING WATER MAINS SHALL BE ABANDONED BY CUTTING AND CAPPING, UPON TESTING & ACCEPTANCE OF NEW WATER MAINS.

RESOURCE AREA LEGEND

COASTAL BANK

30' COASTAL BANK NO DISTURB

50' COASTAL BANK NO BUILD

100' COASTAL BANK BUFFER

BORDERING VEGETATED WETLAND

30' BVW NO DISTURB ZONE

50' BVW NO BUILD ZONE

100' BVW BUFFER ZONE

RIVER BANK

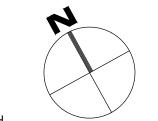
100' RIVERFRONT AREA

200' RIVERFRONT AREA

RESOURCE AREA SEPARATOR

FEMA 100-YEAR FLOOD





NORTH

BOBREK

141 PINE STREET DANVERS, MA 01923 WWW.gobobrek.COM

MANCHESTER DPW 10 CENTRAL STREET MANCHESTER BY THE SEA, MA 01944

JENT

2019 WATER MAIN IMPROVEMENTS

DATE

DESCRIPTION

DATE

STAMP.

RAYMOND STREET WATER MAIN

SHEET NAME

C-30'

SHT NO:

DR BY: BTP

CHK BY: JPB

PROJ NO: 18-014

DATE: JULY 2019

SCALE: 1"=20'

10 0 20 40 FEET

SCALE = 1":20'

- 1. BASE MAPPING OF THE PROJECT SITE HAS BEEN TAKEN FROM THE MANCHESTER BY THE SEA, GIS SYSTEM.
- 2. CONTRACTOR IS TO NOTIFY ENGINEER IMMEDIATELY OF ANY DISCREPANCIES PRIOR TO PROCEEDING WITH PROPOSED WORK.
- 3. THIS PLAN DOES NOT NECESSARILY DEPICT THE EXACT LOCATION AND SIZE OF ALL UTILITIES WHICH MAY EXIST AT THIS TIME INSIDE OR OUTSIDE OF EXISTING OR PROPOSED BUILDINGS, ON THE SUBJECT PROPERTY, WITHIN THE STREET RIGHT-OF-WAY, OR ON ABUTTING LOTS.
- 4. THE ADJACENT ABUTTER(S) MUST BE NOTIFIED TWO WEEKS PRIOR TO MOBILIZATION ON A STREET AND 48 HOURS PRIOR TO A SCHEDULED
- 5. CUTTING AND CAPPING FOR SAID UTILITIES AND REMOVAL/ABANDONMENT/CAPPING BEYOND THE PROPERTY LINE SHALL BE AS PER INSTRUCTED BY THE RESPECTIVE UTILITY COMPANY.
- 6. THE CONTRACTOR IS RESPONSIBLE FOR VERIFYING AND RECORDING THE EXACT LOCATION OF EACH PROPOSED UTILITY CONNECTION.
- 7. CONTACT THE TOWN OF MANCHESTER BY THE SEA FOR THE MARKING OF MANCHESTER MUNICIPAL UTILITIES, CONTACT DIG-SAFE AT 1-888-344-7233 OR 1-800-322-4844 AT LEAST 72 HOURS PRIOR TO EXCAVATION.
- 8. DURING EXCAVATION AND CONSTRUCTION OF PIPES AND STRUCTURES, TRENCHES MUST BE ADEQUATELY BRACED AND PROTECTED AGAINST
- 9. ALL CEMENT LINED DUCTILE IRON PIPE TO BE INSTALLED WITH POLY WRAP PER SPECIFICATIONS.
- 10. ALL FITTINGS TO BE WAX TAPED PER SPECIFICATIONS.
- 11. ALL HARDWARE ON OCEAN & RAYMOND STREET TO BE SS304.
- 12. PROPOSED WATER MAIN TO BE INSTALLED WITHOUT USE OF TEMPORARY BYPASS PIPING. ONE 8-HOUR SHUTDOWN WILL BE PERMITTED FOR EACH CONNECTION TO EXISTING WATER MAIN.
- 13. SILT SOCKS TO BE INSTALLED IN 200' LENGTHS ALONG OCEAN STREET WITHIN THE CURRENT WORK ZONE. CONTRACTOR SHALL REMOVE AND RELOCATE/REPLACE SILT SOCKS AS REQUIRED DURING CONSTRUCTION.
- 14. EXISTING WATER MAINS SHALL BE ABANDONED BY CUTTING AND CAPPING, UPON TESTING & ACCEPTANCE OF NEW WATER MAINS.

RESOURCE AREA LEGEND

COASTAL BANK

30' COASTAL BANK NO DISTURB

50' COASTAL BANK NO BUILD

100' COASTAL BANK BUFFER

BORDERING VEGETATED WETLAND

30' BVW NO DISTURB ZONE

50' BVW NO BUILD ZONE

100' BVW BUFFER ZONE

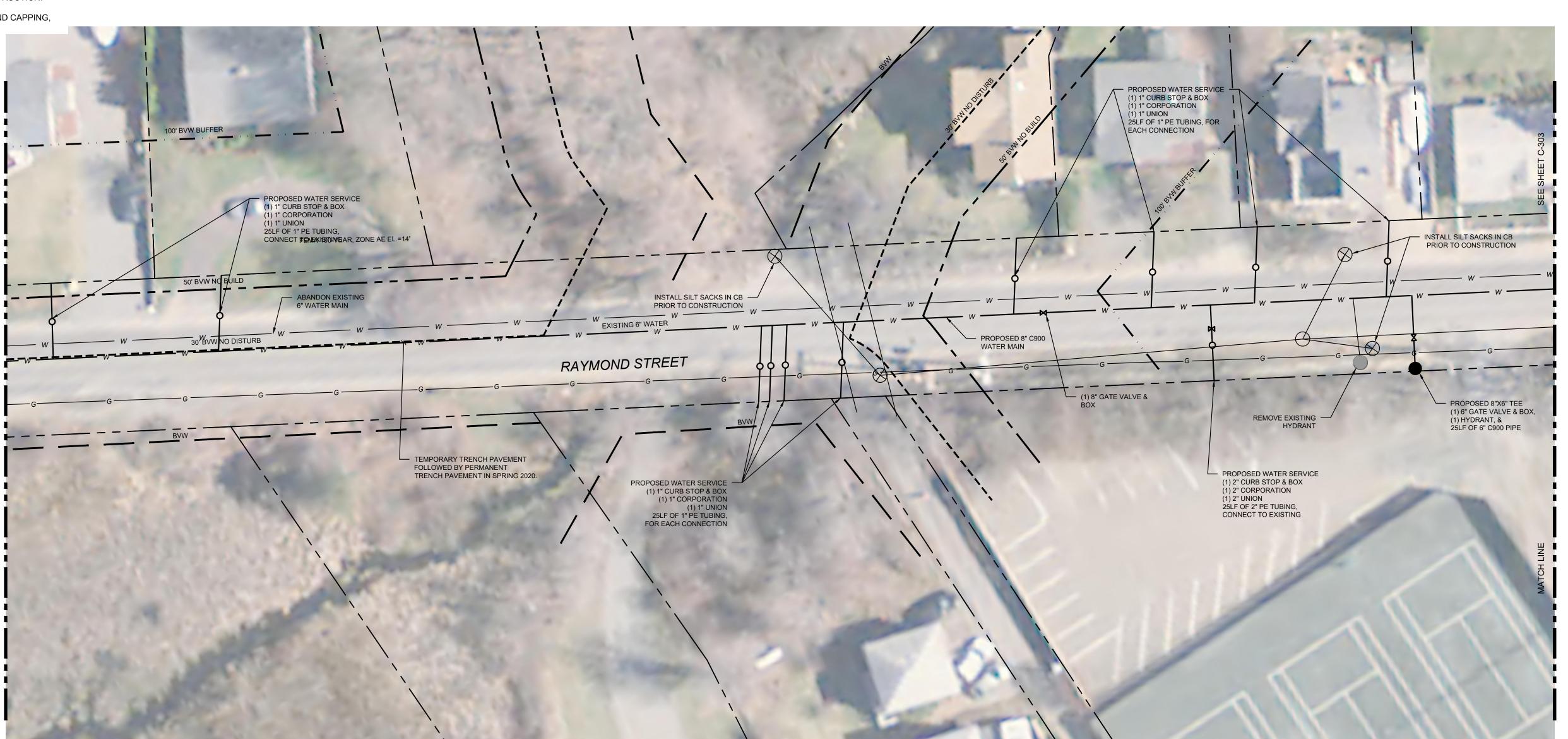
RIVER BANK

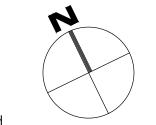
100' RIVERFRONT AREA

200' RIVERFRONT AREA

RESOURCE AREA SEPARATOR

FEMA 100-YEAR FLOOD





NORTH



141 PINE STREET DANVERS, MA 01923 WWW.gobobrek.COM

MANCHESTER DPW 10 CENTRAL STREET MANCHESTER BY THE SEA, MA 01944

IENT

2019 WATER MAIN IMPROVEMENTS

PROJECT INFO

DATE

REV DESCRIPTION

DATE

OF MASSA

JOHN P.
BOBREK

CIVIL

No. 49990

SSISTERES

SSICNAL EXCHANGE

SSISTERES

SSICNAL EXCHANGE

CIVIL

NO. 49990

RAYMOND STREET WATER MAIN

SHEET NAME

40 FEET

SCALE = 1":20'

C-302

SHT NO:	
DR BY:BTP	
CHK BY: JPB	
PROJ NO: 18-014	
DATE: JULY 2019	

- 1. BASE MAPPING OF THE PROJECT SITE HAS BEEN TAKEN FROM THE MANCHESTER BY THE SEA, GIS SYSTEM.
- 2. CONTRACTOR IS TO NOTIFY ENGINEER IMMEDIATELY OF ANY DISCREPANCIES PRIOR TO PROCEEDING WITH PROPOSED WORK.
- 3. THIS PLAN DOES NOT NECESSARILY DEPICT THE EXACT LOCATION AND SIZE OF ALL UTILITIES WHICH MAY EXIST AT THIS TIME INSIDE OR OUTSIDE OF EXISTING OR PROPOSED BUILDINGS, ON THE SUBJECT PROPERTY, WITHIN
- 4. THE ADJACENT ABUTTER(S) MUST BE NOTIFIED TWO WEEKS PRIOR TO MOBILIZATION ON A STREET AND 48 HOURS PRIOR TO A SCHEDULED

THE STREET RIGHT-OF-WAY, OR ON ABUTTING LOTS.

- 5. CUTTING AND CAPPING FOR SAID UTILITIES AND REMOVAL/ABANDONMENT/CAPPING BEYOND THE PROPERTY LINE SHALL BE AS PER INSTRUCTED BY THE RESPECTIVE UTILITY COMPANY.
- 6. THE CONTRACTOR IS RESPONSIBLE FOR VERIFYING AND RECORDING THE EXACT LOCATION OF EACH PROPOSED UTILITY CONNECTION.
- 7. CONTACT THE TOWN OF MANCHESTER BY THE SEA FOR THE MARKING OF MANCHESTER MUNICIPAL UTILITIES, CONTACT DIG-SAFE AT 1-888-344-7233 OR 1-800-322-4844 AT LEAST 72 HOURS PRIOR TO EXCAVATION.
- 8. DURING EXCAVATION AND CONSTRUCTION OF PIPES AND STRUCTURES, TRENCHES MUST BE ADEQUATELY BRACED AND PROTECTED AGAINST
- 9. ALL CEMENT LINED DUCTILE IRON PIPE TO BE INSTALLED WITH POLY WRAP PER SPECIFICATIONS.
- 10. ALL FITTINGS TO BE WAX TAPED PER SPECIFICATIONS.
- 11. ALL HARDWARE ON OCEAN & RAYMOND STREET TO BE \$\$304.
- 12. PROPOSED WATER MAIN TO BE INSTALLED WITHOUT USE OF TEMPORARY BYPASS PIPING. ONE 8-HOUR SHUTDOWN WILL BE PERMITTED FOR EACH CONNECTION TO EXISTING WATER MAIN.

13. SILT SOCKS TO BE INSTALLED IN 200' LENGTHS ALONG OCEAN STREET WITHIN THE CURRENT WORK ZONE. CONTRACTOR SHALL REMOVE AND RELOCATE/REPLACE SILT SOCKS AS REQUIRED DURING CONSTRUCTION.

14. EXISTING WATER MAINS SHALL BE ABANDONED BY CUTTING AND CAPPING, UPON TESTING & ACCEPTANCE OF NEW WATER MAINS.

RESOURCE AREA LEGEND

COASTAL BANK

30' COASTAL BANK NO DISTURB

50' COASTAL BANK NO BUILD

100' COASTAL BANK BUFFER

BORDERING VEGETATED WETLAND

30' BVW NO DISTURB ZONE

50' BVW NO BUILD ZONE

100' BVW BUFFER ZONE

RIVER BANK

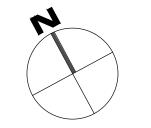
100' RIVERFRONT AREA

200' RIVERFRONT AREA

RESOURCE AREA SEPARATOR

FEMA 100-YEAR FLOOD





NORTH

BOBREK

141 PINE STREET DANVERS, MA 01923 WWW.gobobrek.COM

MANCHESTER DPW 10 CENTRAL STREET MANCHESTER BY THE SEA, MA 01944

NT

2019 WATER MAIN IMPROVEMENTS

PROJECT INFO

DATE

DESCRIPTION

DATE

JOHN P.
BOBREK
CIVIL
No. 49990

STAMP.

RAYMOND STREET WATER MAIN

HEET NAME:

C-303

SHT NO:

DR BY: BTP

CHK BY: JPB

PROJ NO: 18-014

DATE: JULY 2019

SCALE: 1"=20'

40 FEET

SCALE = 1":20'

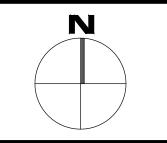
- 1. BASE MAPPING OF THE PROJECT SITE HAS BEEN TAKEN FROM THE MANCHESTER BY THE SEA, GIS SYSTEM.
- 2. CONTRACTOR IS TO NOTIFY ENGINEER IMMEDIATELY OF ANY DISCREPANCIES PRIOR TO PROCEEDING WITH PROPOSED WORK.
- 3. THIS PLAN DOES NOT NECESSARILY DEPICT THE EXACT LOCATION AND SIZE OF ALL UTILITIES WHICH MAY EXIST AT THIS TIME INSIDE OR OUTSIDE OF EXISTING OR PROPOSED BUILDINGS, ON THE SUBJECT PROPERTY, WITHIN THE STREET RIGHT-OF-WAY, OR ON ABUTTING LOTS.
- 4. THE ADJACENT ABUTTER(S) MUST BE NOTIFIED TWO WEEKS PRIOR TO MOBILIZATION ON A STREET AND 48 HOURS PRIOR TO A SCHEDULED
- 5. CUTTING AND CAPPING FOR SAID UTILITIES AND REMOVAL/ABANDONMENT/CAPPING BEYOND THE PROPERTY LINE SHALL BE AS PER INSTRUCTED BY THE RESPECTIVE UTILITY COMPANY.
- 6. THE CONTRACTOR IS RESPONSIBLE FOR VERIFYING AND RECORDING THE EXACT LOCATION OF EACH PROPOSED UTILITY CONNECTION.
- 7. CONTACT THE TOWN OF MANCHESTER BY THE SEA FOR THE MARKING OF MANCHESTER MUNICIPAL UTILITIES, CONTACT DIG-SAFE AT 1-888-344-7233 OR 1-800-322-4844 AT LEAST 72 HOURS PRIOR TO EXCAVATION.
- 8. DURING EXCAVATION AND CONSTRUCTION OF PIPES AND STRUCTURES, TRENCHES MUST BE ADEQUATELY BRACED AND PROTECTED AGAINST
- 9. ALL CEMENT LINED DUCTILE IRON PIPE TO BE INSTALLED WITH POLY WRAP PER SPECIFICATIONS.
- 10. ALL FITTINGS TO BE WAX TAPED PER SPECIFICATIONS.
- 11. ALL HARDWARE ON OCEAN & RAYMOND STREET TO BE SS304.
- 12. PROPOSED WATER MAIN TO BE INSTALLED WITHOUT USE OF TEMPORARY BYPASS PIPING. ONE 8-HOUR SHUTDOWN WILL BE PERMITTED FOR EACH CONNECTION TO EXISTING WATER MAIN.
- 13. SILT SOCKS TO BE INSTALLED IN 200' LENGTHS ALONG OCEAN STREET WITHIN THE CURRENT WORK ZONE. CONTRACTOR SHALL REMOVE AND RELOCATE/REPLACE SILT SOCKS AS REQUIRED DURING CONSTRUCTION.
- 14. EXISTING WATER MAINS SHALL BE ABANDONED BY CUTTING AND CAPPING, UPON TESTING & ACCEPTANCE OF NEW WATER MAINS.

RESOURCE AREA LEGEND

COASTAL BANK **— — —** 30' COASTAL BANK NO DISTURB 50' COASTAL BANK NO BUILD 100' COASTAL BANK BUFFER BORDERING VEGETATED WETLAND 30' BVW NO DISTURB ZONE 50' BVW NO BUILD ZONE 100' BVW BUFFER ZONE 100' RIVERFRONT AREA 200' RIVERFRONT AREA RESOURCE AREA SEPARATOR

FEMA 100-YEAR FLOOD





BOBREK

141 PINE STREET DANVERS, MA 01923 WWW.gobobrek.COM

MANCHESTER DPW 10 CENTRAL STREET MANCHESTER BY THE SEA, MA 01944

2019 WAIER ווירואו Albente Ments

PROJECT INFO

REV DESCRIPTION DATE BOBR**EK** CIVIL

RAYMOND STREET WATER MAIN

SHEET NAME:

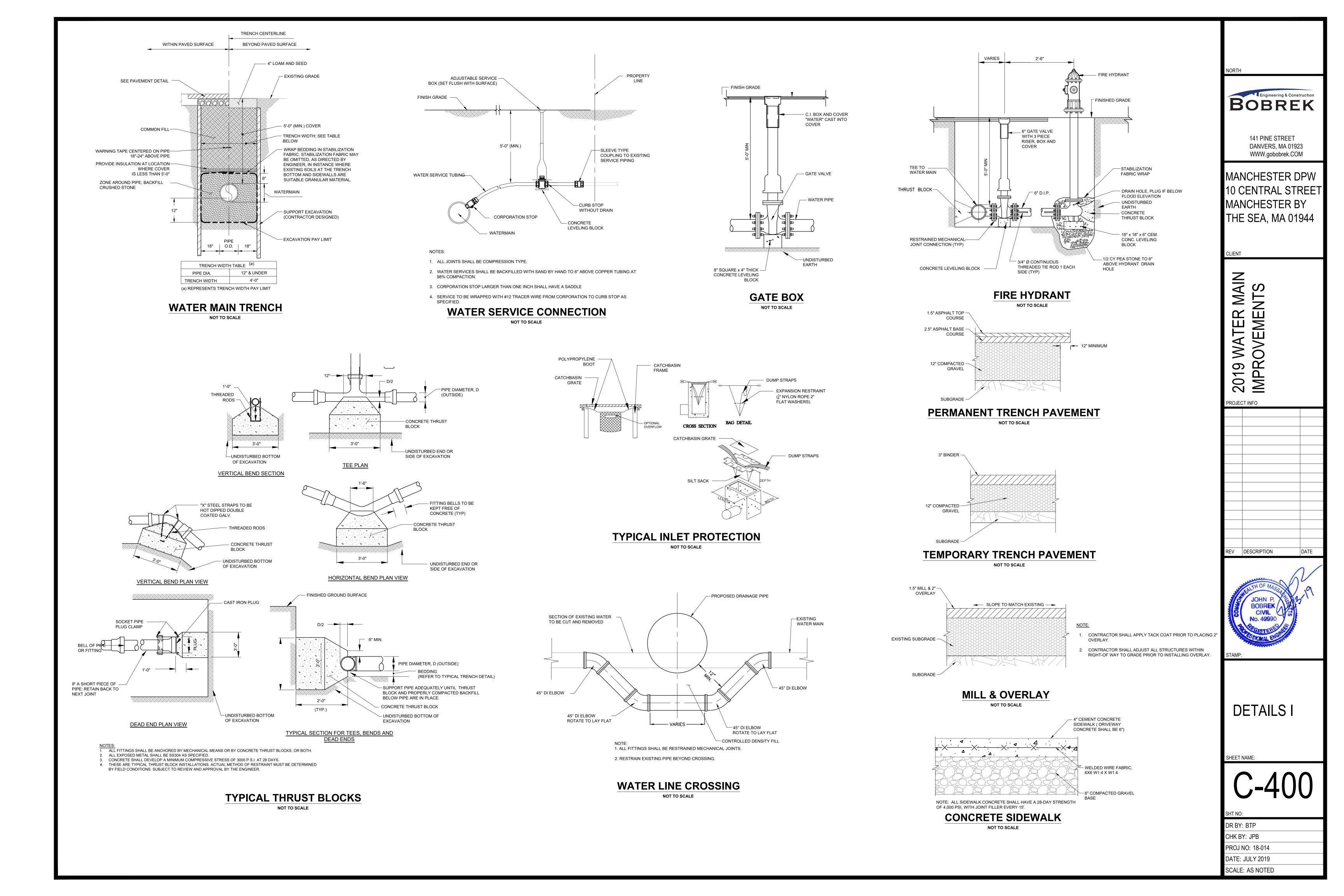
DR BY: BTP CHK BY: JPB PROJ NO: 18-014

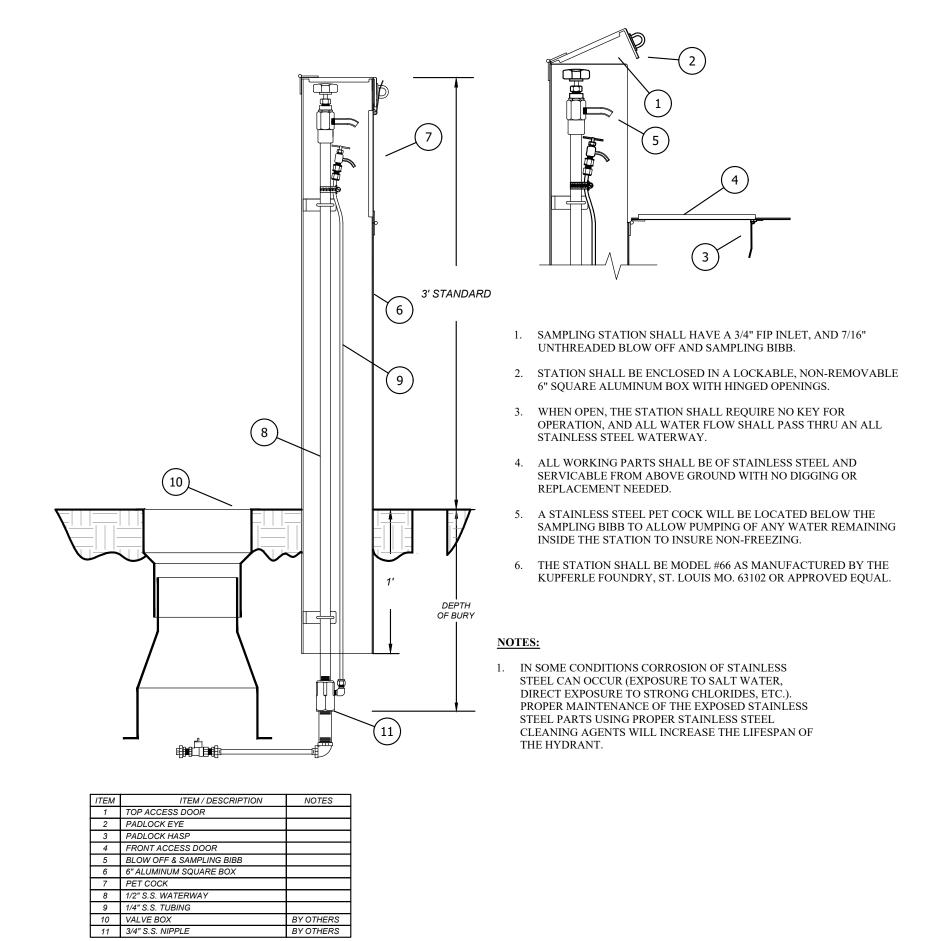
DATE: JULY 2019

SCALE: 1"=20'

40 FEET

SCALE = 1":20'





SAMPLE STATION

NOT TO SCALE




141 PINE STREET DANVERS, MA 01923 WWW.gobobrek.COM

MANCHESTER DPW 10 CENTRAL STREET MANCHESTER BY THE SEA, MA 01944

2019 WATER MAIN IMPROVEMENTS PROJECT INFO

REV DESCRIPTION



DETAILS II

DR BY: BTP

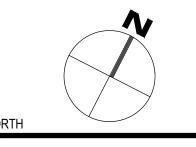
CHK BY: JPB PROJ NO: 18-014

DATE: JULY 2019

SCALE: AS NOTED

- 1. BASE MAPPING OF THE PROJECT SITE HAS BEEN TAKEN FROM THE MANCHESTER BY THE SEA, GIS SYSTEM.
- 2. CONTRACTOR IS TO NOTIFY ENGINEER IMMEDIATELY OF ANY DISCREPANCIES PRIOR TO PROCEEDING WITH PROPOSED WORK.
- 3. THIS PLAN DOES NOT NECESSARILY DEPICT THE EXACT LOCATION AND SIZE OF ALL UTILITIES WHICH MAY EXIST AT THIS TIME INSIDE OR OUTSIDE OF EXISTING OR PROPOSED BUILDINGS, ON THE SUBJECT PROPERTY, WITHIN THE STREET RIGHT-OF-WAY, OR ON ABUTTING LOTS.
- 4. THE ADJACENT ABUTTER(S) MUST BE NOTIFIED PRIOR TO THE START OF CONSTRUCTION.
- 5. CUTTING AND CAPPING FOR SAID UTILITIES AND REMOVAL/ABANDONMENT/CAPPING BEYOND THE PROPERTY LINE SHALL BE AS PER INSTRUCTED BY THE RESPECTIVE UTILITY COMPANY.
- 6. THE CONTRACTOR IS RESPONSIBLE FOR VERIFYING AND RECORDING THE EXACT LOCATION OF EACH PROPOSED UTILITY CONNECTION.
- 7. CONTACT THE TOWN OF MANCHESTER BY THE SEA FOR THE MARKING OF MANCHESTER MUNICIPAL UTILITIES, CONTACT DIG-SAFE AT 1-888-344-7233 OR 1-800-322-4844 AT LEAST 72 HOURS PRIOR TO EXCAVATION.
- 8. DURING EXCAVATION AND CONSTRUCTION OF PIPES AND STRUCTURES, TRENCHES MUST BE ADEQUATELY BRACED AND PROTECTED AGAINST
- 9. ALL CEMENT LINED DUCTILE IRON PIPE TO BE INSTALLED WITH POLY WRAP PER SPECIFICATIONS.
- 10. ALL FITTINGS OUTSIDE OF C900 LIMITS TO BE WAX TAPED PER SPECIFICATIONS.
- 11. ALL HARDWARE ON OCEAN & RAYMOND STREET TO BE SS304.
- 12. PROPOSED WATER MAIN TO BE INSTALLED WITHOUT USE OF TEMPORARY BYPASS PIPING. ONE 8-HOUR SHUTDOWN WILL BE PERMITTED FOR EACH CONNECTION TO EXISTING WATER MAIN.
- 13. SILT SOCKS TO BE INSTALLED IN 200' LENGTHS ALONG OCEAN STREET WITHIN THE CURRENT WORK ZONE. CONTRACTOR SHALL REMOVE AND RELOCATE/REPLACE SILT SOCKS AS REQUIRED DURING CONSTRUCTION.
- 14. EXISTING WATER MAINS SHALL BE ABANDONED BY CUTTING AND CAPPING, UPON TESTING & ACCEPTANCE OF NEW WATER MAINS.
- 15. OVERLEDGE ROAD RESTORATION TO INCLUDE TEMPORARY TRENCH PAVE FOR THE WINTER, AND PERMANENT TRENCH RESTORATION IN SPRING 2020 IN PAVED AREAS.
- 16. NON-PAVED AREAS TO BE RESTORED WITH 12" COMPACTED GRAVEL PER SPECIFICATIONS.





BOBREK


141 PINE STREET DANVERS, MA 01923 WWW.gobobrek.COM

MANCHESTER DPW 10 CENTRAL STREET MANCHESTER BY THE SEA, MA 01944

NT

2019 WATER MAIN IMPROVEMENTS

'	DESCRIPTION	DATE



ADD ALT. 1 OVERLEDGE WATER MAIN

SHEET NA

SCALE = 1":40'

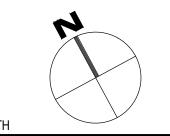
C-500

SHT NO:	
DR BY: BTP	
CHK BY: JPB	
PROJ NO: 18-014	_

DATE: JULY 2019
SCALE: 1"=40'

- 1. BASE MAPPING OF THE PROJECT SITE HAS BEEN TAKEN FROM THE MANCHESTER BY THE SEA, GIS SYSTEM.
- 2. CONTRACTOR IS TO NOTIFY ENGINEER IMMEDIATELY OF ANY DISCREPANCIES PRIOR TO PROCEEDING WITH PROPOSED WORK.
- 3. THIS PLAN DOES NOT NECESSARILY DEPICT THE EXACT LOCATION AND SIZE OF ALL UTILITIES WHICH MAY EXIST AT THIS TIME INSIDE OR OUTSIDE OF EXISTING OR PROPOSED BUILDINGS, ON THE SUBJECT PROPERTY, WITHIN THE STREET RIGHT-OF-WAY, OR ON ABUTTING LOTS.
- 4. THE ADJACENT ABUTTER(S) MUST BE NOTIFIED TWO WEEKS PRIOR TO MOBILIZATION ON A STREET AND 48 HOURS PRIOR TO A SCHEDULED
- 5. CUTTING AND CAPPING FOR SAID UTILITIES AND REMOVAL/ABANDONMENT/CAPPING BEYOND THE PROPERTY LINE SHALL BE AS PER INSTRUCTED BY THE RESPECTIVE UTILITY COMPANY.
- 6. THE CONTRACTOR IS RESPONSIBLE FOR VERIFYING AND RECORDING THE EXACT LOCATION OF EACH PROPOSED UTILITY CONNECTION.
- 7. CONTACT THE TOWN OF MANCHESTER BY THE SEA FOR THE MARKING OF MANCHESTER MUNICIPAL UTILITIES, CONTACT DIG-SAFE AT 1-888-344-7233 OR 1-800-322-4844 AT LEAST 72 HOURS PRIOR TO EXCAVATION.
- 8. DURING EXCAVATION AND CONSTRUCTION OF PIPES AND STRUCTURES, TRENCHES MUST BE ADEQUATELY BRACED AND PROTECTED AGAINST
- 9. ALL CEMENT LINED DUCTILE IRON PIPE TO BE INSTALLED WITH POLY WRAP PER SPECIFICATIONS.
- 10. ALL FITTINGS TO BE WAX TAPED PER SPECIFICATIONS.
- 11. ALL HARDWARE ON OCEAN & RAYMOND STREET TO BE SS304.
- 12. PROPOSED WATER MAIN TO BE INSTALLED WITHOUT USE OF TEMPORARY BYPASS PIPING. ONE 8-HOUR SHUTDOWN WILL BE PERMITTED FOR EACH CONNECTION TO EXISTING WATER MAIN.
- 13. SILT SOCKS TO BE INSTALLED IN 200' LENGTHS ALONG OCEAN STREET WITHIN THE CURRENT WORK ZONE. CONTRACTOR SHALL REMOVE AND RELOCATE/REPLACE SILT SOCKS AS REQUIRED DURING CONSTRUCTION.
- 14. EXISTING WATER MAINS SHALL BE ABANDONED BY CUTTING AND CAPPING, UPON TESTING & ACCEPTANCE OF NEW WATER MAINS.
- 15. OVERLEDGE ROAD RESTORATION TO INCLUDE TEMPORARY TRENCH PAVE FOR THE WINTER, FOLLOWED BY PERMANENT TRENCH RESTORATION IN SPRING 2020






BOBREK

141 PINE STREET DANVERS, MA 01923 WWW.gobobrek.COM

MANCHESTER DPW 10 CENTRAL STREET MANCHESTER BY THE SEA, MA 01944

2019 WATER MAIN IMPROVEMENTS PROJECT INFO

REV DESCRIPTION



ADD ALT. 2 BUTLER AVE. WATER

DR BY:BTP CHK BY: JPB PROJ NO: 18-014

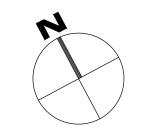
DATE: JULY 2019

SCALE: 1"=40'

SCALE = 1":40'

- 1. BASE MAPPING OF THE PROJECT SITE HAS BEEN TAKEN FROM THE MANCHESTER BY THE SEA, GIS SYSTEM.
- 2. CONTRACTOR IS TO NOTIFY ENGINEER IMMEDIATELY OF ANY DISCREPANCIES PRIOR TO PROCEEDING WITH PROPOSED WORK.
- 3. THIS PLAN DOES NOT NECESSARILY DEPICT THE EXACT LOCATION AND SIZE OF ALL UTILITIES WHICH MAY EXIST AT THIS TIME INSIDE OR OUTSIDE OF EXISTING OR PROPOSED BUILDINGS, ON THE SUBJECT PROPERTY, WITHIN THE STREET RIGHT-OF-WAY, OR ON ABUTTING LOTS.
- 4. THE ADJACENT ABUTTER(S) MUST BE NOTIFIED PRIOR TO THE START OF CONSTRUCTION.
- 5. CUTTING AND CAPPING FOR SAID UTILITIES AND REMOVAL/ABANDONMENT/CAPPING BEYOND THE PROPERTY LINE SHALL BE AS PER INSTRUCTED BY THE RESPECTIVE UTILITY COMPANY.
- 6. THE CONTRACTOR IS RESPONSIBLE FOR VERIFYING AND RECORDING THE EXACT LOCATION OF EACH PROPOSED UTILITY CONNECTION.
- 7. CONTACT THE TOWN OF MANCHESTER BY THE SEA FOR THE MARKING OF MANCHESTER MUNICIPAL UTILITIES, CONTACT DIG-SAFE AT 1-888-344-7233 OR 1-800-322-4844 AT LEAST 72 HOURS PRIOR TO EXCAVATION.
- 8. DURING EXCAVATION AND CONSTRUCTION OF PIPES AND STRUCTURES, TRENCHES MUST BE ADEQUATELY BRACED AND PROTECTED AGAINST
- 9. ALL CEMENT LINED DUCTILE IRON PIPE TO BE INSTALLED WITH POLY WRAP PER SPECIFICATIONS.
- 10. ALL FITTINGS TO BE WAX TAPED PER SPECIFICATIONS.
- 11. ALL HARDWARE ON OCEAN & RAYMOND STREET TO BE SS304.
- 12. PROPOSED WATER MAIN TO BE INSTALLED WITHOUT USE OF TEMPORARY BYPASS PIPING. ONE 8-HOUR SHUTDOWN WILL BE PERMITTED FOR EACH CONNECTION TO EXISTING WATER MAIN.
- 13. SILT SOCKS TO BE INSTALLED IN 200' LENGTHS ALONG OCEAN STREET WITHIN THE CURRENT WORK ZONE. CONTRACTOR SHALL REMOVE AND RELOCATE/REPLACE SILT SOCKS AS REQUIRED DURING CONSTRUCTION.
- 14. EXISTING WATER MAINS SHALL BE ABANDONED BY CUTTING AND CAPPING, UPON TESTING & ACCEPTANCE OF NEW WATER MAINS.
- 15. VICTORIA ROAD RESTORATION TO INCLUDE TEMPORARY TRENCH PAVE FOR THE WINTER, FOLLOWED BY PERMANENT TRENCH RESTORATION IN SPRING





BOBREK

141 PINE STREET DANVERS, MA 01923 WWW.gobobrek.COM

MANCHESTER DPW 10 CENTRAL STREET MANCHESTER BY THE SEA, MA 01944

JENT

2019 WATER MAIN IMPROVEMENTS

PROJECT INFO

REV DESCRIPTION



STAMP.

ADD ALT. 3 VICTORIA RD. WATER

SHEET NAME

C-502

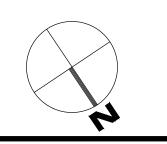
DR BY: BTP
CHK BY: JPB

SCALE = 1":20'

CHK BY: JPB
PROJ NO: 18-014
DATE: JULY 2019
SCALE: 1"=20'

- 1. BASE MAPPING OF THE PROJECT SITE HAS BEEN TAKEN FROM THE MANCHESTER BY THE SEA, GIS SYSTEM.
- CONTRACTOR IS TO NOTIFY ENGINEER IMMEDIATELY OF ANY DISCREPANCIES PRIOR TO PROCEEDING WITH PROPOSED WORK.
- 3. THIS PLAN DOES NOT NECESSARILY DEPICT THE EXACT LOCATION AND SIZE OF ALL UTILITIES WHICH MAY EXIST AT THIS TIME INSIDE OR OUTSIDE OF EXISTING OR PROPOSED BUILDINGS, ON THE SUBJECT PROPERTY, WITHIN THE STREET RIGHT-OF-WAY, OR ON ABUTTING LOTS.
- 4. THE ADJACENT ABUTTER(S) MUST BE NOTIFIED PRIOR TO THE START OF CONSTRUCTION.
- 5. CUTTING AND CAPPING FOR SAID UTILITIES AND REMOVAL/ABANDONMENT/CAPPING BEYOND THE PROPERTY LINE SHALL BE AS PER INSTRUCTED BY THE RESPECTIVE UTILITY COMPANY.
- 6. THE CONTRACTOR IS RESPONSIBLE FOR VERIFYING AND RECORDING THE EXACT LOCATION OF EACH PROPOSED UTILITY CONNECTION.
- 7. CONTACT THE TOWN OF MANCHESTER BY THE SEA FOR THE MARKING OF MANCHESTER MUNICIPAL UTILITIES, CONTACT DIG-SAFE AT 1-888-344-7233 OR 1-800-322-4844 AT LEAST 72 HOURS PRIOR TO EXCAVATION.
- 8. DURING EXCAVATION AND CONSTRUCTION OF PIPES AND STRUCTURES, TRENCHES MUST BE ADEQUATELY BRACED AND PROTECTED AGAINST
- 9. ALL CEMENT LINED DUCTILE IRON PIPE TO BE INSTALLED WITH POLY WRAP PER SPECIFICATIONS.
- 10. ALL FITTINGS OUTSIDE OF C900 LIMITS TO BE WAX TAPED PER SPECIFICATIONS.
- 11. ALL HARDWARE ON OCEAN & RAYMOND STREET TO BE SS304.
- 12. PROPOSED WATER MAIN TO BE INSTALLED WITHOUT USE OF TEMPORARY BYPASS PIPING. ONE 8-HOUR SHUTDOWN WILL BE PERMITTED FOR EACH CONNECTION TO EXISTING WATER MAIN.
- 13. SILT SOCKS TO BE INSTALLED IN 200' LENGTHS ALONG OCEAN STREET WITHIN THE CURRENT WORK ZONE. CONTRACTOR SHALL REMOVE AND RELOCATE/REPLACE SILT SOCKS AS REQUIRED DURING CONSTRUCTION.
- 14. EXISTING WATER MAINS SHALL BE ABANDONED BY CUTTING AND CAPPING, UPON TESTING & ACCEPTANCE OF NEW WATER MAINS.
- 15. MAGNOLIA AVENUE RESTORATION TO INCLUDE TEMPORARY TRENCH PAVE FOR THE WINTER, FOLLOWED BY PERMANENT TRENCH RESTORATION IN SPRING 2020





BOBREK

141 PINE STREET DANVERS, MA 01923 WWW.gobobrek.COM

MANCHESTER DPW 10 CENTRAL STREET MANCHESTER BY THE SEA, MA 01944

2019 WATER MAIN IMPROVEMENTS

PROJECT INFO

REV DESCRIPTION BOBREK CIVIL No. 49990

ADD ALT. 4 **MAGNOLIA**

WATER EXT.

DR BY: BTP CHK BY: JPB

120 FEET

SCALE = 1":60'

PROJ NO: 18-014 DATE: JULY 2019 SCALE: 1"=60'